
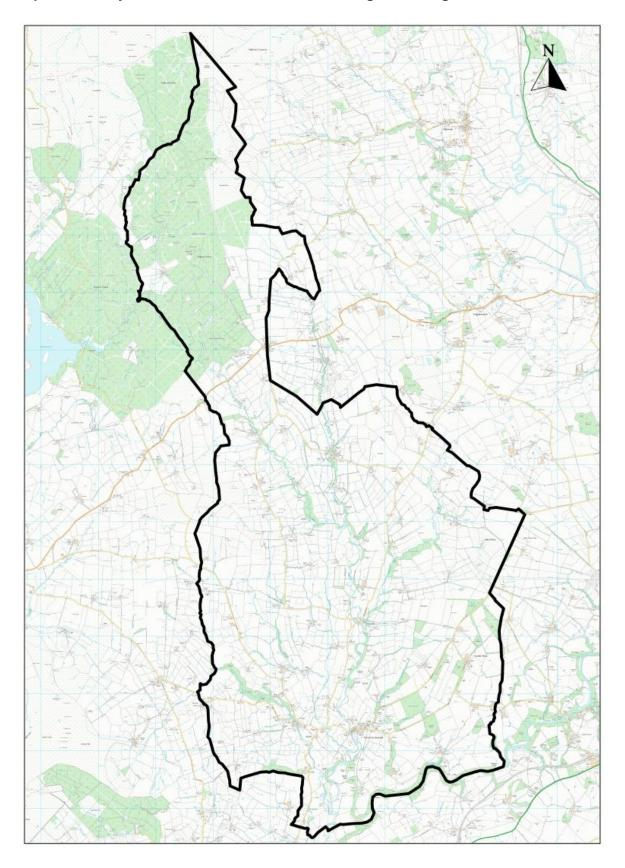


Bolton by Bowland and Gisburn Forest
Submission Neighbourhood Plan
Consultation Statement
(September 2016)



Map 1 Bolton by Bowland and Gisburn Forest Designated Neighbourhood Area



1.0 Introduction and Background

- 1.1 This Consultation Statement has been prepared in accordance with The Neighbourhood Planning (General) Regulations 2012 (SI No. 637) Part 5 Paragraph 15 (2)¹ which defines a "consultation statement" as *a document which*
 - (a) contains details of the persons and bodies who were consulted about the proposed neighbourhood development plan;
 - (b) explains how they were consulted;
 - (c) summarises the main issues and concerns raised by the persons consulted; and
 - (d) describes how these issues and concerns have been considered and, where relevant, addressed in the proposed neighbourhood development plan.
- 1.2 Bolton by Bowland and Gisburn Forest Neighbourhood Development Plan has been prepared in response to the Localism Act 2011, which gives parish councils and other relevant bodies, new powers to prepare statutory Neighbourhood Plans to help guide development in their local areas. These powers give local people the opportunity to shape new development, as planning applications are determined in accordance with national planning policy and the local development plan, and neighbourhood plans form part of this Framework. Other new powers include Community Right to Build Orders whereby local communities have the ability to grant planning permission for new buildings.
- 1.3 Bolton by Bowland, Sawley and Gisburn Forest are three individual parishes who have united to form a single Parish Council. The Parish Council think Neighbourhood Planning is an important right to exercise.
- 1.4 At its meeting on 4th Nov 2013, the Parish Council approved a proposal to start work on a Neighbourhood Plan. The recommendations agreed were
 - A Neighbourhood Plan be produced under the auspices of the Parish Council
 - That all 3 wards in the Parish are included in the designated area to be covered by the Plan
 - That a Steering Group be appointed to drive the production of the Plan
 - That the first stage of consultation with residents be implemented
 - That an initial budgetary provision of £2000 be allocated to the project.
- 1.5 The PC discussion was informed by a presentation/discussion held a few weeks earlier with Colin Hirst, Head of Regeneration and Housing at Ribble Valley Borough Council (RVBC) and David Ingham, Partnership Officer from RVBC at which the concept of a Neighbourhood Plan and the processes involved in producing one were explored.
- 1.6 As a first step, a 'preliminary meeting' was held in Bolton by Bowland Village Hall on 17th December 2013 at which a presentation was made by the Steering Group on the concept of a Neighbourhood Plan and what was involved in producing one.

-

¹ http://www.legislation.gov.uk/uksi/2012/637/contents/made

- 1.7 All existing village organisations were asked to send 2 or 3 representatives. In this way it was felt we would get a good cross section of people reasonably in touch with village opinion from their existing involvement in the various activities of their organisations.
- 1.8 The meeting was well attended (34), was supportive of the project and felt the presentation format appropriate for a series of open meetings proposed in each village hall.
- 1.9 A leaflet explaining what a Neighbourhood Plan involved and the benefits it might bring to the community was delivered to all households in the Parish in early January 2014. It also gave details of the scheduled public meetings and encouraged people to attend. The leaflet was written, designed, printed and distributed entirely by volunteer help and therefore at no cost to the PC. A copy of the leaflet is included at Appendix I.
- 1.10 In January 2014, a series of public meetings were held in each of the village halls in the areas covered by the three parishes. Public meetings were held in each Village Hall as follows:

Sawley- 20th Jan 55 attended Tosside - 22nd Jan 20 attended Bolton by Bowland - 23rd Jan 57 attended

- 1.11 At the end of each meeting, a vote was taken on a show of hands on whether there was support for continuing with the work of putting together a Neighbourhood Plan.
- 1.12 The Tosside (Gisburn Forest) and Bolton by Bowland meetings were unanimous in support. The Sawley meeting voted 20 in favour, 30 against and 5 abstentions.
- 1.13 The PC held a Special Meeting on 3rd Feb to consider the outcomes from the first phase of consultation and decided to go ahead with an application for designated area status covering the 2 wards in favour and reluctantly to exclude Sawley.
- 1.14 In February 2014 the Parish Council applied to be designated a Neighbourhood Planning Area. Ribble Valley Borough Council approved this application covering the parishes of Bolton by Bowland and Gisburn Forest in May 2014. (See Map 1 Designated Area). In May 2014 the Parish Council was successful in securing funding from Government Agency Locality to support the preparation of the Neighbourhood Development Plan.

2.0 Draft Neighbourhood Plan Development and Informal Public Consultation

- 2.2 The Bolton by Bowland and Gisburn Forest Neighbourhood Plan Steering Group held workshop events which took place in April and May 2014. The flyer, programme and full report is included at Appendix II
- 2.3 A series of four workshops were held across the Neighbourhood Plan area, which were well attended by residents. The question posed to the workshops is as follows:
 - "What are the issues we want our neighbourhood plan to address?"
- 2.4 The workshops were structured around the following points
 - Aim discussion centred on the overall aim for the plan.
 - Miracle Box If you had a magic wand, what is the one thing above all else that you would make different.
 - What is good about the area including action points?
 - What is not good about the area including action points?
- 2.5 The analysis of the outcomes from the workshops is divided into the following sections and identified the following issues:

Overall aim

- 2.6 The overall aim for the neighbourhood plan was developed through the workshops.
- 2.7 The comments from the workshop groups in relation to the overall aim were as follows:
 - 1. Our Neighbourhood Plan will provide for growth in Bolton by Bowland and Gisburn Forest. It will preserve and enhance the traditional character and lifestyle of our communities.
 - 2. The purpose of our NP for growth and development and improvement of existing facilities in BxB and GF which is sufficient to preserve and enhance the traditional character and lifestyle of our communities.
 - 3. The purpose of our NP is to provide a Plan for sustainable growth in BxB and GF which enhances the traditional character and lifestyle of our communities.
 - 4. The Plan is not just about growth, about preservation and enhancement. Delete 'growth'; growth would be a bi-product of preservation and enhancement.
 - 5. Conservation area retain the character/purpose. Development not just about housing What we have and building from it (from what we have)
 - 6. NP to enhance local character
 - improving viability of local businesses and facilities
 - to allow impractical and uneconomic buildings to play a future role in society
 - develop landscape for future generations flora and fauna
 - water/services for new developments to be improved.

- 2.8 Taking account of comments and suggestions the aim for the Neighbourhood Plan is as follows:
 - "The purpose of the Neighbourhood Plan is to provide for sustainable growth which enhances the traditional character and lifestyle of our communities"
- 2.9 This aim was retested at the later Housing Consultation Event held in November 2014 and was endorsed by 90% of those attending.

Housing

- 2.10 Comments were made in all the Issues workshops held in April/May 2014 on the sustainability of the community and preservation and extension of amenities into the future. It was felt that the age balance in the population profile would need to be addressed as the views were that there is an aging profile and a relative lack of younger people in the area presently.
- 2.11 In response to the comments received relating to housing the following suggested actions were recorded:
 - Selective new housing and especially an investigation into affordable housing in the right places and on the right conditions, perhaps specifically for younger people.
 - Encouragement of conversion of barns/existing buildings for housing provision in the countryside.
 - Sheltered housing or housing for older residents.

Community Facilities

- 2.12 All workshops emphasised the value of a strong sense of community, friendly people and active involvement in community activities. The importance of the existing village amenities was stressed and there was concern that some of these had been lost or were under threat, and so needed supporting and extending.
- 2.13 In response to these comments the following suggested actions were recorded:
 - Support and encourage existing amenities i.e. churches and chapels, school, village halls, pubs, shop.
 - Encourage greater involvement in existing organisations by a wider cross section, and especially greater participation by younger people.
 - The main additional amenity suggested was playground/sports area/park/picnic area (in both Bolton by Bowland and Tosside)

Environment

- 2.14 A lot of emphasis was placed on the attractive and unspoilt natural beauty of our environment, not only in terms of scenery and wildlife but also the traditional and historical, and yet diverse character of our villages. The importance of our AONB location was recognised as well as access to the countryside for walking and cycling, or just good fresh air.
- 2.15 In response to these comments the following suggested actions were recorded:

- Need to include plan to preserve the natural beauty of the area
- Strict planning constraints to ensure any development preserves the traditional character of the environment, including landscape.

Transport/Roads

- 2.16 General accessibility and relatively quiet roads are valued but widespread concern was expressed about deterioration in a number of areas. The bus services in the area are poor in Tosside and non-existent in Bolton by Bowland and Holden; the traffic volume and speeds create problems; there is inadequate parking provision within Holden, and it is debatable in Tosside and Holden; and the lack of roadside footpaths in villages and roads are generally not pedestrian friendly.
- 2.17 In response to these comments the following suggested actions in relation to transport were recorded:
 - Support improvements to bus services in the area.
 - Support improvements to roads to reduce the negative impacts of increased traffic volume, size and speeds.
 - Support improvements to car parking provision in villages.
 - Support improvements and creation of roadside footpaths in villages

Infrastructure/Services

- 2.18 The designated area is in an AONB in an extensive rural setting. This location comes with a significant commuting disadvantage with the main employment areas of Manchester and Leeds being between two and four-hour daily commuting times. The plan should promote and improve teleworking (home working) within the designated area by supporting the projects to improve broadband speeds available to residents.
- 2.19 In response to these comments the following suggested actions were recorded:
 - Support infrastructure developments necessary to increase broadband speeds across the area.
 - Support improvements to gas and water supplies in the area.

Business Development/Tourism

2.20 There was support for promoting tourism and developing local businesses, including provision of facilities through conversion of old or unused buildings in appropriate ways. Action in other areas such as improving public transport, better electronic communications and sustaining pubs and shops would also encourage further business development.

Ongoing Consultation

2.21 Following the workshops, a newsletter was published updating the community on the progress of the Neighbourhood Plan. This is included at Appendix III

- 2.22 With regards to the concerns raised by the community, the relevant planning related issues have been taken forward in the Neighbourhood Plan, and those that are not planning related are identified at Appendix E in the Neighbourhood Plan as Parish Actions. These will be taken forward by the Parish Council.
- 2.23 Each draft of the Neighbourhood Plan built on this earlier work led by the Neighbourhood Plan Steering Group.
- 2.24 The Steering Group have been working to identify possible housing opportunities in the village of Bolton by Bowland. This work has been undertaken to increase the sustainability of the village and try to retain the services that we have. Initially two sites were identified (Sites 1 and 2 on proposals map), however further work with Bolton Hall Estate (the landowner) has identified an additional site (Site 3), which the landowner would like to see come forward for future development. A consultation event to explore these issues was held. This was attended by 63 people.
- 2.25 Of the attendees, 90% were in favour of continuation with a Neighbourhood Plan based on growth.

76% were in favour of Site 1 59% were in favour of Site 2 29% were in favour of Site 3

2.26 In relation to total growth over the plan period to 2028

43% wanted 5 or less houses. 57% wanted 6 or more houses.

2.27 The Steering Group envisaged each site being developed for housing and an area of greenspace/amenity space.

- 3.0 Formal Consultation on the Bolton by Bowland and Gisburn Forest Draft Neighbourhood Development Plan Monday 19th January 2015 until 5pm Sunday 1st March 2015.
- 3.1 The public consultation on the Bolton by Bowland and Gisburn Forest Draft Neighbourhood Plan was carried out in accordance with The Neighbourhood Planning (General) Regulations 2012 (SI No. 637) Part 5 Pre-submission consultation and publicity, paragraph 14. This states that:

Before submitting a plan proposal to the local planning authority, a qualifying body must—

- (a) publicise, in a manner that is likely to bring it to the attention of people who live, work or carry on business in the neighbourhood area
- (i) details of the proposals for a neighbourhood development plan;
- (ii) details of where and when the proposals for a neighbourhood development plan may be inspected;
- (iii) details of how to make representations; and
- (iv) the date by which those representations must be received, being not less than 6 weeks from the date on which the draft proposal is first publicised;
- (b) consult any consultation body referred to in paragraph 1 of Schedule 1 whose interests the qualifying body considers may be affected by the proposals for a neighbourhood development plan; and
- (c) send a copy of the proposals for a neighbourhood development plan to the local planning authority.
- 3.2 The Bolton by Bowland and Gisburn Forest Draft Neighbourhood Plan was published for formal consultation for 6 weeks from Monday 19th January 2015 until 5pm Sunday 1st March 2015. The Screening Report for Strategic Environmental Assessment (SEA) of the Neighbourhood Plan, undertaken by Kirkwells, was also published alongside, for consultation with English Heritage, Natural England and the Environment Agency on behalf of Ribble Valley Borough Council.
- 3.3 The Draft Neighbourhood Plan, the SEA screening report and a copy of the Response Form were available for viewing and downloading from the Bolton by Bowland and Gisburn Forest Group Parish Online website www.tsbparish.org.uk. Consultation responses were invited using the accompanying Response Form (provided in Appendix IV) to the Parish Clerk via an email to irdholmes@btinternet.com or by printing out and submitting to a postal address: Cathy Holmes, Clerk to Bolton by Bowland, Gisburn Forest and Sawley Parish Council, Higher Scarloom House, Holden, Lancashire. BB4 7PF. Written responses were also invited using the advertised postal address.
- 3.4 An e-mail or letter was sent to all Consultation Bodies, providing information about the consultation dates, and the locations where the Draft Plan and accompanying documents could be viewed and downloaded. Respondents were invited to complete the Response Form and to submit completed forms / other comments by email or by post to the Parish Clerk. A copy of the email, letter and response form is provided in Appendix IV.

- 3.5 The Steering Group (in discussion with their planning consultants) felt that a drop in event would not be the most effective way to consult with local residents in Bolton by Bowland and Gisburn Forest. Instead other methods of raising awareness and encouraging engagement were used including the following:
 - Delivery of a flyer (see Appendix IV) to all households in the Parish and local businesses
 - Display of the flyer on 3 No Parish Council notice boards
- 3.6 The Parish website advised that hard copies of all the documents were available to view at the following locations:
 - Village Hall Bolton by Bowland,
 - Village Shop Bolton by Bowland,
 - Information Centre Bolton by Bowland,
 - St Peter & St Paul's Church Bolton by Bowland,
 - Community Hall Tosside,
 - St Bartholomew's CE Church Tosside.
 - In addition, all Parish Councillors and Steering Group members had a copy that was available to view on request by appointment.
- 3.7 A copy of the Draft Neighbourhood Plan was submitted to Ribble Valley Borough Council.

4.0 Summary of Consultation Responses to the Draft Neighbourhood Plan

Table 1 below sets out the responses submitted to the Draft Neighbourhood Plan, together with information about how these responses have been considered by the Parish Council and have informed the amendments to the Submission Neighbourhood Plan. Table 2 sets out responses from the Consultation Bodies to the SEA Screening Report.

Table 1 Summary of Consultation Responses and Consideration of Responses, Bolton by Bowland and Gisburn Forest Draft Neighbourhood Plan.

Ref.	Consultee	Page	Para.	Policy	Support /	Comments received	Parish Council	Amendments to NP
No.	Name	No.	No.	No.	Object / Comment		Comments	
1-1	Cllr Elms				Comment	Thank you for info and keeping me informed.	Comments noted	No change
2-2	Highways Agency				Comment	Having considered the draft plan, there are no comments that the Highways Agency would need to make.	Comments noted	No change
3-3	Environment Agency		5.2		Support	We support the reference to flooding as a constraint in Objective 6.	Comments noted	No change
3-4	Environment Agency		6.14 6.15 6.16 6.17		Comment	These sections discuss the proposed site allocations and flood risk. Our flood maps indicate that Sites 1 and 2 are in Flood Zone 1. As they are less than 1 hectare in size they would not require a site specific flood risk assessment (FRA) under the National Planning Policy Framework (NPPF).	Comments noted	No change
3-5	Environment Agency		6.16	BBGF1 and 2	Comment	Site 3 is wholly within Flood Zones 2 and 3. We estimate the size of the site as approximately 9500m2 of which approximately 6900 m2 is in Flood Zone 2 and the remainder in Flood Zone 3 (a map showing the Flood Zones for this site is attached). It is our opinion that as the site is greenfield then it is likely to be Flood Zone 3b, i.e. functional floodplain. The Planning Practice Guidance (PPG) to the NPPF states that housing is classed as 'more vulnerable' and	Comments noted. Following discussions with the land owner and the response of the community, the Steering Group agree to delete Site 3.	Site 3 is deleted from the housing allocations.

Ref.	Consultee	Page	Para.	Policy	Support /	Comments received	Parish Council	Amendments to NP
No.	Name	No.	No.	No.	Object /		Comments	
					Comment			
						therefore incompatible development in Flood Zone		
						3b. We would recommend that the site boundary is		
						redrawn to exclude Flood Zone 3b or it is specifically		
						stated that it will be allocated as local greenspace as		
						part of any development. Alternatively, the land		
						owner may wish to challenge our flood maps as they		
						are based on modelling and therefore indicative.		
						It should also be noted that any development within		
						8m of the top of the river bank of Skirden Beck or Kirk		
						Beck would require our consent as they are classified		
						as Main River. This would only affect Site 3 of the		
						proposed sites.		
3-6	Environment			BBGF1	Comment	The proposed site in Tosside is in Flood Zone 1 and	Comments noted	No change
	Agency					less than 1 hectare in size and therefore a FRA would		
						not be required.		
3-7	Environment			BBGF2	Comment	Phasing of New Housing Development: this Policy	Comments noted.	Policy BBGF2 deleted,
	Agency					states under Phase 2 that a community consultation	See also 3-5 above.	renumber subsequent
						exercise will determine whether Site 2 or Site 3 is the		policies.
						most appropriate if further development is required.	Site 3 now deleted.	
						If both sites are allocated in the Neighbourhood Plan	Therefore, phasing in	
						this determination may be in conflict with the	Policy BBGF2 is no	
						Sequential Test as this requires that sites at least risk	longer required.	
						of flooding are developed first, unless there is a		
2.0	F			BBCEE		specific reason that Site 2 is undevelopable.	6	No. of contrast
3-8	Environment			BBGF5	Comment	We support the requirement to include Sustainable	Comments noted	No change
2.0	Agency	1		DDC547	C	Drainage Systems in any new development.	Camanante	Delete Delier DDC547
3-9	Environment			BBGF17	Comment	Flooding: we support the intention of this Policy but	Comments noted.	Delete Policy BBGF17,
	Agency					feel that it is not necessary as it duplicates existing	Agreed to delete	renumber subsequent
						controls. Any development proposed in Flood Zones 2	Policy BBGF17	policies.
						or 3, including Site 3, would require a FRA which		

Ref.	Consultee	Page	Para.	Policy	Support /	Comments received	Parish Council	Amendments to NP
No.	Name	No.	No.	No.	Object /		Comments	
					Comment			
						would require the measures in the Policy to be		
						considered. In addition, applying flood resilience		
						measures to property boundaries would effectively		
						reduce the capacity of the floodplain in which the development was sited. This would likely result in an		
						objection from the Environment Agency unless		
						compensatory flood storage was provided elsewhere.		
3-10	Environment			BBGF18	Support	We support this strategy as it is in conformity with	Comments noted	No change
3-10	Agency			DDGI 10	Support	Policy DME6: Water Management of the Ribble Valley	Comments noted	No change
	/ igency					Core Strategy and adds further detail to support this		
						Policy.		
3-11	Environment			BBGF19	Comment	Renewable Energy: this policy refers only to wind	Comments noted.	Policy BBGF19 Renewable
	Agency					energy. Given the nature of the watercourses in the	Steering Group agree	Energy amended in
						area, the Parish Council may wish to consider	to include hydro	accordance with Forest of
						reference to hydro-electric schemes in this policy.	schemes in Policy	Bowland guidance.
							BBGF19.	
4-12	Architectural			BBGF5	Comment	Crime and community safety are a significant	Comments noted	No change
	Liaison					consideration with regard to detrimental effect on		
	Officer					residential amenity. Lancashire Constabulary have		
						dedicated Architectural Liaison Officers whose role is		
						to design out crime opportunities on new		
						development and encourage the inclusion of Secured		
						by Design principles to create safer communities with		
						fewer crime risks. Natural surveillance, adequate		
						boundary treatments to promote a sense of ownership and adequate physical security measures		
						form part of these design principles which should be		
						encouraged to promote safe neighbourhoods and		
						deter crime, anti-social behaviour and nuisance.		

Ref.	Consultee	Page	Para.	Policy	Support /	Comments received	Parish Council	Amendments to NP
No.	Name	No.	No.	No.	Object /		Comments	
					Comment			
						Lancashire Constabulary seek to work with Bolton-by-		
						Bowland, Gisburn Forest & Sawley Parish Council to		
						design out crime and nuisance risks within new		
						development to create safer communities.		
5-13	English					Thank you for consulting English Heritage, on this	Comments noted	No change
	Heritage					occasion we have no comment to make on the		
						application to designate a Neighbourhood Plan Area,		
						we do not need to be consulted at future stages		
						unless the developing plan proposes significant		
						impacts or changes in relation to designated heritage		
						assets or their setting that would require statutory		
						notification to English Heritage by virtue of		
						government notification procedures,		
6-14	Michael				Support	I have read the plan and wish to record my thanks to	Comments noted	No change
	Dakin					those concerned for all the hard work put in so far. I		
						do think our village could do with modest expansion		
						and the phased approach looks good.		
7-15	Richard		4.17		Comment	Firstly, paragraph 4.17 is ambiguous. The comment	Comments noted and	4.17 (now 3.17) - Remove
	Matthews		&			'there is inadequate parking provision within Holden,	agreed.	sentence
			4.18			and it is debatable in Tosside and Holden;' does not		"there is adequate
						make sense. More important however is the inclusion		parking provision within
						of a parking need in Holden at all. It should be		Holden and it is
						remembered that extensive consultations and surveys		debateable in Tosside and
						took place in Holden to contribute to the		Holden"
						neighbourhood plan and these were accepted by the		
						Steering Group as a valid contribution to the		4.18 (now 3.18) –
						formation of the plan.		Remove 3 rd Bullet point
						The comprehensive view of Holden residents was that		"Support improvements
						additional public parking was definitely not wanted		to car parking provision in
						since this would worsen the problem of the		villages."

Ref.	Consultee	Page	Para.	Policy	Support /	Comments received	Parish Council	Amendments to NP
No.	Name	No.	No.	No.	Object /		Comments	
					Comment			
						unwelcome increase in traffic now passing through the village. The circulated notes from the Holden Meeting of 21st August specifically refer to there being no "wish to have a public car park in village and that vehicles visiting the nursery should be parked within the nursery curtilage." This on street parking issue connected with Holden Clough Nursery was already being dealt with by the Borough. If the overwhelming opinion of Holden residents is to be reflected in the plan, which I understood was indeed the objective, I would suggest that the statement that there is inadequate parking provision in Holden is deleted from Para 4.17. Therefore, it follows that in Para 4.18 under suggested actions, the proposal to "Support improvements to car parking provision in villages." is far too broad and should refer to the specific villages where this need has been identified. This should certainly not include Holden		Amend 4.17 (now 3.17) – As indicated in following comment amend last sentence to read "and the lack of roadside footpaths in between villages and roads are not generally pedestrian friendly.
7-16	Richard Matthews		6.39 & 6.40		Comment	The observation in Local Evidence that there is inadequate parking provision in Holden is extremely misleading and again does not reflect the views of Holden residents who have been consulted extremely thoroughly. There is no wish to extend car parking provision in Holden as this will inevitably worsen the unwelcome increase in traffic now passing through the village. Residents are more than happy for walkers to pass through the hamlet using the existing network of paths but object strongly to the suggestion of a public parking provision which would encourage the	Comments noted and agreed.	Paragraph 6.39 (Now 5.3.1) - Remove sentence "there is adequate parking provision within Holden and it is debateable in Tosside and Holden" Paragraph 6.40 (Now 5.3.2) – Remove 3 rd Bullet point

Ref.	Consultee	Page	Para.	Policy	Support /	Comments received	Parish Council	Amendments to NP
No.	Name	No.	No.	No.	Object /		Comments	
					Comment			
No.	Name	No.	No.	No.		use of Holden as the starting point for such walks and thus destroy the peaceful nature of the hamlet which is core to what makes it attractive in the first place. The circulated notes from the Holden Meeting of 21st August specifically refer to there being no "wish to have a public car park in village and that vehicles visiting the nursery should be parked within the nursery curtilage." The residents' concerns regarding on road parking connected with visitors to Holden Clough nursery are the subject of planning processes within the Borough. If the overwhelming opinion of the Holden residents is to be reflected in the Plan, which I understood was indeed the objective, I would request that the statement that "there is inadequate parking provision in Holden" is deleted from Para 6.39. Therefore, it follows that in Para 6.40 under suggested actions, the proposal to "Support improvements to car parking in villages" is far too broad and I would request that it be modified	Comments	"Support improvements to car parking provision in villages." Paragraph 6.39 (Now 5.3.1) – Amend last sentence to read "and the lack of roadside footpaths in between villages and roads are not generally pedestrian friendly.
						far too broad and I would request that it be modified to refer to the specific villages where the residents have identified this need. This should certainly not include Holden. Returning to Para 6.39, I fail to see how "the lack of roadside footpaths in villages" can be addressed without ruining the character of both Holden and Bolton by Bowland. It was my understanding from the workshop notes that there was some interest in roadside footpaths between villages, but not within		

Ref.	Consultee	Page	Para.	Policy	Support /	Comments received	Parish Council	Amendments to NP
No.	Name	No.	No.	No.	Object /		Comments	
					Comment			
						the villages. If I am correct, I would request the wording be modified to read " of roadside footpaths in between villages." Similarly, in Para 6.40 under suggested actions, I would request the wording be modified to read " of		
					 	roadside footpaths in between villages."		
7-17	Richard Matthews	52	6		Comment	The extensive consultations in Holden on the issue of roads were extremely clear that there was no wish to increase the size of the road from Copy Nook to Holden. It was strongly felt that to do so would very seriously detract from the attractive rural nature of the area. This view was expressed in the circulated notes from the Holden Meeting of 21st August which said "It was strongly agreed that widening the lane was not something that was desirable and would impact adversely on the character of Holden village." The question of asking to have the lane widened was also put in the Holden View questionnaire and 75% were of the opinion that widening would impact adversely on the character of Holden village and the visual aspect of entry into it. Additionally, a significant number thought that widening would increase the current problem regarding excessive speed on this section of road. There is much concern about the volume and speed of traffic now using this and other roads in the village but this issue has to be addressed by other means. There are several possibilities, which have been identified, and I note that this issue has been addressed in Policy BBGF6 and F7.	Comments noted and agreed.	Appendix D - Amend paragraph 6 to read as follows: "The consultation workshops indicated a strong feeling from Holden residents and other locals that the attractive dry stone walled lane from Copy Nook to Holden intended for local and farming traffic is now having to cope with vast amounts of leisure traffic either carrying bikers to Gisburn Forest or visitors to the Holden Clough restaurant, a purpose for which it was never intended and one for which it is extremely unsuitable. This has been

Ref.	Consultee	Page	Para.	Policy	Support /	Comments received	Parish Council	Amendments to NP
No.	Name	No.	No.	No.	Object /		Comments	
					Comment			
						I would therefore suggest that the words "too small for the current traffic volumes" rather implies that widening is needed. I request that the above first paragraph be modified to read as follows: - The consultation workshops indicated a strong feeling from Holden residents and other locals that the attractive dry stone walled lane from Copy Nook to Holden intended for local and farming traffic is now having to cope with vast amounts of leisure traffic either carrying bikers to Gisburn Forest or visitors to the Holden Clough restaurant, a purpose for which it was never intended and one for which it is extremely unsuitable. This has been communicated		communicated to Lancashire County Council but with limited budget they are not proposing any changes. The Parish Council has adopted this issue and will continue to propose & discuss with the County Council possible improvements to the road that are appropriate to the rural area."
8-18	Lynne McDonough & John McDonough		4.17 & 4.18		Comment	to propose and discuss with the County Council possible traffic restrictions, calming and in keeping improvements to the road. Firstly, paragraph 4.17 does not make sense. The comment 'there is inadequate parking provision within Holden, and it is debatable in Tosside and Holden;' What is "it" which is debateable in Tosside. However, of greater importance is that a parking need in Holden should have been included at all. Please remember that extensive consultations and surveys took place in Holden to contribute to the neighbourhood plan and these were accepted by the Steering Group as a valid contribution to the formation of the plan. Following these consultations and surveys the overwhelming view of Holden residents was that additional public parking was definitely not wanted	See 7.15	See 7.15

Ref.	Consultee	Page	Para.	Policy	Support /	Comments received	Parish Council	Amendments to NP
No.	Name	No.	No.	No.	Object /		Comments	
					Comment			
						since this would worsen the problem of the unwelcome increase in traffic now passing through the village. The circulated notes from the Holden Meeting of 21st August specifically refer to there being no "wish to have a public car park in village and that vehicles visiting the nursery should be parked within the nursery curtilage." This on street parking issue connected with Holden Clough Nursery was already being dealt with by the Borough. If the overwhelming opinion of Holden residents is to be reflected in the plan, which I understood was the objective in the first place, I would suggest that the statement that there is inadequate parking provision in Holden is deleted from Para 4.17. Therefore, it follows that in Para 4.18 under suggested actions, the proposal to "Support improvements to car parking provision in villages." is far too broad and should refer to the specific villages where this need has been identified. This should certainly not include Holden.		
8-19	Lynne McDonough and John McDonough		6.39 & 6.40		Comment	The observation in Local Evidence that there is inadequate parking provision in Holden is totally misleading and does not reflect the views of Holden residents who were extensively consulted on this issue. There is no wish to extend car parking provision in Holden as this will inevitably worsen the current unsatisfactory increase in traffic flows now passing through the village. Residents are more than happy for walkers to pass through the hamlet using the existing network of paths but object strongly to the	See 7.16	See 7.16

No. Name No. No. Object / Comment	Comments
Commont	Confinents
Comment	
suggestion of a public parking pro encourage the use of Holden as t such walks and thus destroy the public the hamlet which is essentially wattractive in the first place. The cithe Holden Meeting of 21st Augu there being no "wish to have a puvillage and that vehicles visiting the parked within the nursery curtilated concerns regarding on road parking visitors to Holden Clough nursery planning processes within the Bolf the overwhelming opinion of the tobe reflected in the Plan, which indeed the objective, I would required the objective, I would required the statement that "there is inadequated in Holden" is deleted from Para 6. Therefore, it follows that in Para actions, the proposal to "Support car parking in villages" is far took request that it be modified to refull the proposal to "support car parking in villages" is far took request that it be modified to refull ages where the residents have this should certainly not include Returning to Para 6.39, I fail to se roadside footpaths in villages" ca without ruining the character of Bolton by Bowland. It was my uniform the proposal to Bolton by Bowland. It was my uniform the proposal to Bolton by Bowland. It was my uniform the proposal to Bolton by Bowland. It was my uniform the proposal to Bolton by Bowland. It was my uniform the proposal to Bolton by Bowland. It was my uniform the proposal to Bolton by Bowland. It was my uniform the proposal to the	the starting point for peaceful nature of hat makes it irculated notes from ist specifically refer to sublic car park in he nursery should be ge." The residents' ing connected with a re the subject of rough. The holden residents is a lunderstood was uest that the sate parking provision is a general subject of improvements to proad and I would fer to the specific te identified this need. Holden. See how "the lack of in be addressed both Holden and derstanding from the

Ref.	Consultee	Page	Para.	Policy	Support /	Comments received	Parish Council	Amendments to NP
No.	Name	No.	No.	No.	Object / Comment		Comments	
						not within the villages. This being the case, I would request the wording be modified to read " of roadside footpaths in between villages." Similarly, in Para 6.40 under suggested actions, I would request the wording be modified to read " of roadside footpaths in between villages."		
8-20	Lynne McDonough and John McDonough	52	6		Comment	On the contrary, the extensive consultations in Holden on the issue of roads were extremely clear. There was no wish to increase the size of the road from Copy Nook to Holden. It was strongly felt that to do so would very seriously detract from the attractive rural nature of the area. This view was expressed in the circulated notes from the Holden Meeting of 21st August which said "It was strongly agreed that widening the lane was not something that was desirable and would impact adversely on the character of Holden village." The question of asking to have the lane widened was also put in the Holden View questionnaire and 75% were of the opinion that widening would impact adversely on the character of Holden village and the visual aspect of entry into it. Additionally, a significant number thought that widening would increase the current problem regarding excessive speed on this section of road. There is much concern about the volume and speed of traffic now using this and other roads in the village but this issue has to be addressed by other means. There are several possibilities, which have been identified, and I note that this issue has been addressed in Policy BBGF6 and F7.	See 7.17	See 7.17

Ref.	Consultee	Page	Para.	Policy	Support /	Comments received	Parish Council	Amendments to NP
No.	Name	No.	No.	No.	Object /		Comments	
					Comment			
						I would suggest that the words "too small for the		
						current traffic volumes" is rather misleading and		
						implies that widening is needed. I request that the		
						above first paragraph be modified to read as follows: -		
						The consultation workshops indicated a strong feeling		
						from Holden residents that lane from Copy Nook to		
						Holden which was originally intended for local and		
						farming traffic is now having to cope with vast		
						amounts of leisure traffic either carrying bikers to		
						Gisburn Forest or visitors to the Holden Clough		
						restaurant. This was a purpose for which it was never		
						intended and one for which it is extremely unsuitable.		
						The overwhelming feeling amongst Holden residents		
						is that some measures other than widening which		
						would lead to a worsening of the traffic problems in		
						Holden should be investigated. This issues needs to		
						be addressed by other means than widening. There		
						are several possibilities which have been identified		
						including possible traffic restrictions/calming		
						measures to the road and it is noted that this issue		
						has been addressed in Policy BBGF6 and F7. This has		
						been communicated to Lancashire County Council but		
						with limited budget they are not proposing any		
						changes. The Parish Council has adopted this issue		
						and will continue to propose and discuss with the		
						County Council possible measures to improve the road		
						in line with the views of the overwhelming majority of		
						the Holden residents.		

Ref.	Consultee	Page	Para.	Policy	Support /	Comments received	Parish Council	Amendments to NP
No.	Name	No.	No.	No.	Object /		Comments	
					Comment			
9-21	George Brookes	16	4.17 & 4.18		Comment	Firstly, paragraph 4.17 is ambiguous. The comment 'there is inadequate parking provision within Holden, and it is debatable in Tosside and Holden;' does not make sense. More important however is the inclusion of a parking need in Holden at all. It should be remembered that extensive consultations and surveys took place in Holden to contribute to the neighbourhood plan and these were accepted by the Steering Group as a valid contribution to the formation of the plan. The comprehensive view of Holden residents was that additional public parking was definitely not wanted since this would worsen the problem of the unwelcome increase in traffic now passing through the village. The circulated notes from the Holden Meeting of 21st August specifically refer to there being no "wish to have a public car park in village and that vehicles visiting the nursery should be parked within the nursery curtilage." This on street parking issue connected with Holden Clough Nursery was already being dealt with by the Borough. If the overwhelming opinion of Holden residents is to be reflected in the plan, which I understood was indeed the objective, I would suggest that the statement that there is inadequate parking provision in Holden is deleted from Para 4.18 under suggested actions, the proposal to "Support improvements to car parking provision in villages." is far too broad and	See 7.15	See 7.15

Ref.	Consultee	Page	Para.	Policy	Support /	Comments received	Parish Council	Amendments to NP
No.	Name	No.	No.	No.	Object /		Comments	
					Comment			
						should refer to the specific villages where this need		
						has been identified. This should certainly not include		
						Holden.		
9-22	George	29	6.39		Comment	The observation in Local Evidence that there is	See 7.16	See 7.16
	Brookes		&			inadequate parking provision in Holden is extremely		
			6.40			misleading and again does not reflect the views of		
						Holden residents who have been consulted extremely		
						thoroughly. There is no wish to extend car parking		
						provision in Holden as this will inevitably worsen the		
						unwelcome increase in traffic now passing through		
						the village. Residents are more than happy for walkers to pass through the hamlet using the existing network		
						of paths but object strongly to the suggestion of a		
						public parking provision which would encourage the		
						use of Holden as the starting point for such walks and		
						thus destroy the peaceful nature of the hamlet which		
						is core to what makes it attractive in the first place.		
						The circulated notes from the Holden Meeting of 21st		
						August specifically refer to there being no "wish to		
						have a public car park in village and that vehicles		
						visiting the nursery should be parked within the		
						nursery curtilage." The residents' concerns regarding		
						on road parking connected with visitors to Holden		
						Clough nursery are the subject of planning processes		
						within the Borough.		
						If the overwhelming opinion of the Holden residents is		
						to be reflected in the Plan, which I understood was		
						indeed the objective, I would request that the		
						statement that "there is inadequate parking provision		
						in Holden" is deleted from Para 6.39.		

Ref.	Consultee	Page	Para.	Policy	Support /	Comments received	Parish Council	Amendments to NP
No.	Name	No.	No.	No.	Object /		Comments	
					Comment			
						Therefore, it follows that in Para 6.40 under suggested actions, the proposal to "Support improvements to car parking in villages" is far too broad and I would request that it be modified to refer to the specific villages where the residents have identified this need. This should certainly not include Holden. Returning to Para 6.39, I fail to see how "the lack of roadside footpaths in villages" can be addressed without ruining the character of both Holden and Bolton by Bowland. It was my understanding from the workshop notes that there was some interest in roadside footpaths between villages, but not within the villages. If I am correct, I would request the wording be modified to read " of roadside footpaths in between villages." Similarly, in Para 6.40 under suggested actions, I would request the wording be modified to read " of roadside footpaths in between villages."		
9-23	George Brookes	52	6		Comment	The extensive consultations in Holden on the issue of roads were extremely clear that there was no wish to increase the size of the road from Copy Nook to Holden. It was strongly felt that to do so would very seriously detract from the attractive rural nature of the area. This view was expressed in the circulated notes from the Holden Meeting of 21st August which said "It was strongly agreed that widening the lane was not something that was desirable and would impact adversely on the character of Holden village." The question of asking to have the lane widened was	See 7.17	See 7.17

Ref.	Consultee	Page	Para.	Policy	Support /	Comments received	Parish Council	Amendments to NP
No.	Name	No.	No.	No.	Object /		Comments	
					Comment			
						also put in the Holden View questionnaire and 75%		
						were of the opinion that widening would impact		
						adversely on the character of Holden village and the		
						visual aspect of entry into it. Additionally, a significant		
						number thought that widening would increase the		
						current problem regarding excessive speed on this		
						section of road. There is much concern about the		
						volume and speed of traffic now using this and other		
						roads in the village but this issue has to be addressed		
						by other means. There are several possibilities, which		
						have been identified, and I note that this issue has		
						been addressed in Policy BBGF6 and F7.		
						I would therefore suggest that the words "too small		
						for the current traffic volumes" rather implies that		
						widening is needed. I request that the above first		
						paragraph be modified to read as follows: -		
						The consultation workshops indicated a strong feeling		
						from Holden residents and other locals that the		
						attractive dry stone walled lane from Copy Nook to		
						Holden intended for local and farming traffic is now		
						having to cope with vast amounts of leisure traffic		
						either carrying bikers to Gisburn Forest or visitors to		
						the Holden Clough restaurant, a purpose for which it		
						was never intended and one for which it is extremely		
						unsuitable. This has been communicated		
						to propose and discuss with the County Council		
						possible traffic restrictions, calming and in keeping		
						improvements to the road.		

Ref.	Consultee	Page	Para.	Policy	Support /	Comments received	Parish Council	Amendments to NP
No.	Name	No.	No.	No.	Object /		Comments	
					Comment			
10-24	Sarah Hames- Clarke	16	4.17 & 4.18		Comment	The problem isn't so much inadequate parking provision in Holden as an unacceptable level of traffic attempting to park there and therefore parking on the narrow lane (which, contrary to the signage, is a designated Quiet Lane to its end past the bridge). As representatives from RBVC have agreed, traffic using the Nursery should be parking within the Nursery curtilage. The last thing Holden wants is more parking provision which will encourage more visitors and further overflow onto already dangerously-overcrowded roads.	See 7.15	See 7.15
10-25	Sarah Hames- Clarke	29	6.39 & 6.40		Comment	The problem isn't so much inadequate parking provision in Holden as an unacceptable level of traffic attempting to park there and therefore parking on the narrow lane (which, contrary to the signage, is a designated Quiet Lane to its end past the bridge). As representatives from RBVC have agreed, traffic using the Nursery should be parking within the Nursery curtilage. The last thing Holden wants is more parking provision which will encourage more visitors and further overflow onto already dangerously-overcrowded roads.	See 7.16	See 7.16
11-26	Joel Hames- Clarke	16	4.17 & 4.18		Comment	The problem isn't so much inadequate parking provision in Holden as an unacceptable level of traffic attempting to park there and therefore parking on the narrow lane (which, contrary to the signage, is a designated Quiet Lane to its end past the bridge). As representatives from RBVC have agreed, traffic using the Nursery should be parking within the Nursery curtilage. The last thing Holden wants is more parking	See 7.15	See 7.15

Ref.	Consultee	Page	Para.	Policy	Support /	Comments received	Parish Council	Amendments to NP
No.	Name	No.	No.	No.	Object / Comment		Comments	
						provision which will encourage more visitors and further overflow onto already dangerously-overcrowded roads.		
11-27	Joel Hames- Clarke	29	6.39 & 6.40		Comment	The problem isn't so much inadequate parking provision in Holden as an unacceptable level of traffic attempting to park there and therefore parking on the narrow lane (which, contrary to the signage, is a designated Quiet Lane to its end past the bridge). As representatives from RBVC have agreed, traffic using the Nursery should be parking within the Nursery curtilage. The last thing Holden wants is more parking provision which will encourage more visitors and further overflow onto already dangerously-overcrowded roads.	See 7.16	See 7.16
12-28	Nicholas Hellewell	16	4.17 & 4.18		Comment	Firstly, paragraph 4.17 is ambiguous. The comment 'there is inadequate parking provision within Holden, and it is debatable in Tosside and Holden;' does not make sense. More important however is the inclusion of a parking need in Holden at all. It should be remembered that extensive consultations and surveys took place in Holden to contribute to the neighbourhood plan and these were accepted by the Steering Group as a valid contribution to the formation of the plan. The comprehensive view of Holden residents was that additional public parking was definitely not wanted since this would worsen the problem of the unwelcome increase in traffic now passing through the village. The circulated notes from the Holden Meeting of 21st August specifically refer to there	See 7.15	See 7.15

Ref.	Consultee	Page	Para.	Policy	Support /	Comments received	Parish Council	Amendments to NP
No.	Name	No.	No.	No.	Object /		Comments	
					Comment			
						being no "wish to have a public car park in village and		
						that vehicles visiting the nursery should be parked		
						within the nursery curtilage." This on street parking		
						issue connected with Holden Clough Nursery was		
						already being dealt with by the Borough.		
						If the overwhelming opinion of Holden residents is to		
						be reflected in the plan, which I understood was		
						indeed the objective, I would suggest that the		
						statement that there is inadequate parking provision		
						in Holden is deleted from Para 4.17.		
						Therefore, it follows that in Para 4.18 under suggested		
						actions, the proposal to "Support improvements to car parking provision in villages." is far too broad and		
						should refer to the specific villages where this need		
						has been identified. This should certainly not include		
						Holden.		
12-29	Nicholas	29	6.39		Comment	The observation in Local Evidence that there is	See 7.16	See 7.16
12 23	Hellewell		&			inadequate parking provision in Holden is extremely	3007.120	366 7.126
			6.40			misleading and again does not reflect the views of		
						Holden residents who have been consulted extremely		
						thoroughly. There is no wish to extend car parking		
						provision in Holden as this will inevitably worsen the		
						unwelcome increase in traffic now passing through		
						the village. Residents are more than happy for walkers		
						to pass through the hamlet using the existing network		
						of paths but object strongly to the suggestion of a		
						public parking provision which would encourage the		
						use of Holden as the starting point for such walks and		1
						thus destroy the peaceful nature of the hamlet which		1
						is core to what makes it attractive in the first place.		

Ref.	Consultee	Page	Para.	Policy	Support /	Comments received	Parish Council	Amendments to NP
No.	Name	No.	No.	No.	Object /		Comments	
					Comment			
						The circulated notes from the Holden Meeting of 21st August specifically refer to there being no "wish to have a public car park in village and that vehicles visiting the nursery should be parked within the nursery curtilage." The residents' concerns regarding on road parking connected with visitors to Holden Clough nursery are the subject of planning processes within the Borough. If the overwhelming opinion of the Holden residents is to be reflected in the Plan, which I understood was indeed the objective, I would request that the statement that "there is inadequate parking provision in Holden" is deleted from Para 6.39. Therefore, it follows that in Para 6.40 under suggested actions, the proposal to "Support improvements to car parking in villages" is far too broad and I would request that it be modified to refer to the specific villages where the residents have identified this need. This should certainly not include Holden. Returning to Para 6.39, I fail to see how "the lack of roadside footpaths in villages" can be addressed without ruining the character of both Holden and Bolton by Bowland. It was my understanding from the workshop notes that there was some interest in roadside footpaths between villages, but not within the villages. If I am correct, I would request the wording be modified to read " of roadside footpaths in between villages."		

Ref.	Consultee	Page	Para.	Policy	Support /	Comments received	Parish Council	Amendments to NP
No.	Name	No.	No.	No.	Object /		Comments	
					Comment			
						Similarly, in Para 6.40 under suggested actions, I		
						would request the wording be modified to read " of		
						roadside footpaths in between villages."		
12-30	Nicholas	52	6		Comment	The extensive consultations in Holden on the issue of	See 7.17	See 7.17
	Hellewell					roads were extremely clear that there was no wish to		
						increase the size of the road from Copy Nook to		
						Holden. It was strongly felt that to do so would very		
						seriously detract from the attractive rural nature of		
						the area. This view was expressed in the circulated		
						notes from the Holden Meeting of 21st August which		
						said "It was strongly agreed that widening the lane		
						was not something that was desirable and would		
						impact adversely on the character of Holden village."		
						The question of asking to have the lane widened was		
						also put in the Holden View questionnaire and 75%		
						were of the opinion that widening would impact		
						adversely on the character of Holden village and the		
						visual aspect of entry into it. Additionally, a significant		
						number thought that widening would increase the		
						current problem regarding excessive speed on this		
						section of road. There is much concern about the		
						volume and speed of traffic now using this and other		
						roads in the village but this issue has to be addressed		
						by other means. There are several possibilities, which		
						have been identified, and I note that this issue has		
						been addressed in Policy BBGF6 and F7.		
						I would therefore suggest that the words "too small		
						for the current traffic volumes" rather implies that widening is needed. I request that the above first		
						paragraph be modified to read as follows: -		
II.			1			paragraph be mounted to read as follows: -		

Ref.	Consultee	Page	Para.	Policy	Support /	Comments received	Parish Council	Amendments to NP
No.	Name	No.	No.	No.	Object / Comment		Comments	
						The consultation workshops indicated a strong feeling from Holden residents and other locals that the attractive dry stone walled lane from Copy Nook to Holden intended for local and farming traffic is now having to cope with vast amounts of leisure traffic either carrying bikers to Gisburn Forest or visitors to the Holden Clough restaurant, a purpose for which it was never intended and one for which it is extremely unsuitable. This has been communicated		
13-31	Ribble Valley Borough Council				Comment	Is there a plan period for this plan, i.e. a start and an end date? BBGF2 refers to an end date of 2028.	Comments noted and agreed.	Amend front cover to have a start and an end date 2014 - 2028
13-32	Ribble Valley Borough Council		1.23		Comment	Bullet 2 - To what does the 54.3% in brackets refer?	Comments noted. Typos amended.	Amend Para 1.23 Bullet 2 to read as follows "36.2% of these were employed full-time compared to 54.3% across Ribble Valley and 55.2% nationally"
13-33	Ribble Valley Borough Council		4.1		Comment	The document should state that there are other parts of national planning legislation that might have a bearing in addition to NPPF and NPPG.	Comments noted. Include reference to all relevant Acts and Statutory Instruments	Amend Para 3.1 (was 4.1) Add final sentence as follows: "The Neighbourhood Plan must also take account of all other relevant parts of planning legislation."

Ref.	Consultee	Page	Para.	Policy	Support /	Comments received	Parish Council	Amendments to NP
No.	Name	No.	No.	No.	Object /		Comments	
					Comment			
13-34	Ribble Valley Borough Council		4.2 4.3		Comment	The document should make it clearer that the Neighbourhood Plan must be in conformity with the Ribble Valley Core Strategy. While the detail is quoted within Appendix A (which is referred to in 4.4) a clear statement in either 4.2 or 4.3 of this relationship would be helpful.	Comments noted and agreed. Amend Para 4.3	Amend Paragraph 3.3 (was 4.3) to read as follows: "The Bolton by Bowland and Gisburn Forest Neighbourhood Plan has been prepared "in general conformity" with the policies in the Ribble Valley Core Strategy (2008-2029)."
13-35	Ribble Valley Borough Council		6.4		Comment	This contains housing requirement figures that relate to a previous version of the Core Strategy. The correct versions are now within the Adopted Core Strategy Table 4.12 Page 42 which breaks down an overall figure of houses in "Other Settlements" in a more detailed way.	Comments noted. Amend in accordance with adopted Core Strategy	Amend paragraphs 5.1.3 onwards (previously 6.4, 6.5 and 6.6) to reflect Policy DS1 in the Ribble Valley Core Strategy.
13-36	Ribble Valley Borough Council		6.7		Comment	It should be emphasised that these policies relate to Adopted Ribble Valley Core Strategy policies. This would help in reading through further sections of the plan. The three proposed housing sites all appear to be sites mentioned as Included Sites within the RVBC 2013 Strategic Housing Land Availability Assessment (SHLAA) and therefore this document should be referenced within this section.	Comments noted amend accordingly	Amend Para 5.1.7 (was 6.7) as follows: "Other relevant policies in the Ribble Valley Core Strategy (2008-20280 – DMG2, DMH3, DMH4 and the Ribble Valley Strategic Housing Land Assessment (SHLAA) 2013 update."
13-37	Ribble Valley Borough Council		6.9		Comment	The reference to the (RVBC) Local Housing Needs Survey should be referenced in Appendix A as an important technical source.	Comments noted amend accordingly.	Include reference to Housing Needs Survey in Appendix A

Ref.	Consultee	Page	Para.	Policy	Support /	Comments received	Parish Council	Amendments to NP
No.	Name	No.	No.	No.	Object / Comment		Comments	
13-38	Ribble Valley Borough Council		6.11 & 6.12		Comment	It is not clear how any information quoted as general housing need could be translated into actual housing units over the plan's period mentioned in BBGF1 and BBGF2. This is a detailed and important matter and should be set out before any consideration of actual sites is undertaken. Numbers are mentioned within Policy BBGF1 but their derivation should be made clearer here or within 6.13. These numbers would need to be justified to aid in any decisions on relevant planning applications. It is also important that Core Strategy policy DMG2 is adequately referred to in relation to this issue.	Comments noted. Steering Group agree that paragraphs should be amended to include greater justification for future housing	Paras 5.1.3 (6.11) onwards amended to take account of this point. RVBC Policy DMG2 included in justification.
13-39	Ribble Valley Borough Council		6.12 6.13 6.14		Comment	It is also unclear what criteria have been used to select the various sites mentioned and their relative sustainability. What other sites were considered? Is it dependent on SHLAA information? Also Ribble Valley Borough Council are embarking on the development of a formal land allocations Development Plan Document (DPD) and it will be important that there is significant liaison regarding any proposed allocations through the Neighbourhood Plan and through RVBC's document, which will have a series of formal consultations.	Comments noted. The Ribble Valley Borough Council SHLAA update 2013 was used to select the sites	Include RVBC SHLAA selection in justification
13-40	Ribble Valley Borough Council		6.16		Comment	While the various general tests that would apply to Site 3 within Flood Zone 3 are laid out it is still unclear how it could be considered sustainable as a housing site. Is this site the most sustainable solution? Are there not more sustainable sites? There also needs to be a link here to Policy BBGF19 Flooding, which appears later in the document.	Comments noted – Site 3 to be deleted from plan	Site 3 to be deleted from plan

Ref.	Consultee	Page	Para.	Policy	Support /	Comments received	Parish Council	Amendments to NP
No.	Name	No.	No.	No.	Object / Comment		Comments	
13-41	Ribble Valley Borough Council			BBGF1	Comment	Note above concerns over: Inclusion of Site 3 Derivation of housing numbers in final para. New Housing Development (Policy BBFG-1) Proposals map sites 1 – 3: New Housing Development (Policy BBFG-1)	Comments noted. Policy makes reference to development being in accordance with all policies in plan.	Amend proposals maps to reflect reduced number of allocations.
						A number of the identified preferred development/housing sites appear to be adjacent or within close proximity to Designated Heritage Assets (Listed Buildings, Conservation Area, Focal Buildings). It is likely that a number of the areas designated for 'future development' or 'housing' currently play a role in the overall setting/importance and inherent value of the aforementioned assets. A detailed assessment in relation to potential impacts, opportunities/constraints should be undertaken prior to 'site allocations'. Further detailed liaison on this matter on a site by site basis with RVBC officers is recommended. This could involve the development of supplemental guidance that could address a range of important considerations such materials, boundary treatments, roofscapes etc.	Design policy relates to Bolton by Bowland Conservation Area management guide. Further detailed assessments carried out on three sites.	Publish further detailed assessment carried out in Appendix E.
						It is also noted that the Tosside settlement boundary (Map 02) does not appear to match the defined settlement boundary as carried forward by the Adopted Core Strategy.	Amend Tosside boundary to reflect Core Strategy boundary	Amend Tosside boundary to reflect Core Strategy boundary

Ref.	Consultee	Page	Para.	Policy	Support /	Comments received	Parish Council	Amendments to NP
No.	Name	No.	No.	No.	Object / Comment		Comments	
13-42	Ribble Valley Borough Council			BBGF2	Comment	The phasing stated in this policy may be difficult to justify, for instance in terms of development viability considerations. Does it refer to development for market housing or only local needs or both? Also it is not clear how the housing policies here relate to the Core Strategy policies and their emphasis on affordable housing. It should also be mentioned that recent changes to Planning Policy Guidance regarding Planning Obligations and associated thresholds may also have an effect on the local provision of affordable housing and whether or not it would be NPPF compliant.	Comments noted. Due to deletion of Site 3, policy BBGF2 is no longer required.	Delete Policy BBGF2 and renumber subsequent policies
13-43	Ribble Valley Borough Council		6.21		Comment	The reference to following criteria to allow conversion of existing farmstead building to housing needs clarification. Housing within the Open Countryside (i.e. outside defined settlement of Bolton by Bowland and Holden) would need to have regard to the Adopted Core Strategy Key Statement EN2 and policy DMH3.	Comments noted. Criteria checked. Requires slight amendments to ensure policy is in accordance with Policies DMH3 and EN2.	Paragraph 5.1.31 onwards and Policy BBGF3 amended accordingly to reflect RVBC Policy DMH3.
13-44	Ribble Valley Borough Council		6.22		Comment	Clarification is needed to define "exceptional circumstances "envisaged to justify new build?	Comments noted. Amend paragraph to define exceptional circumstance in accordance with RVBC policies.	Amend paragraph 6.22 (now 5.1.27) to include "in accordance with Ribble Valley Core Strategy Policies"
13-45	Ribble Valley Borough Council		6.23 6.24		Comment	Clarification as to the intention of the plan to allow up to 6 new dwellings in each existing farmstead? If it is envisaged that there would only be 1 or 2 such	Comments noted. Amend paragraphs to take out references to numbers to	Amend paragraphs 6.23 (now 5.1.27) onwards accordingly

Ref.	Consultee	Page	Para.	Policy	Support /	Comments received	Parish Council	Amendments to NP
No.	Name	No.	No.	No.	Object / Comment		Comments	
						developments how could this number be justified and what site criteria could be used to judge applications? It is noted that the recent changes to the GPDO	remove any ambiguity. Para 6.27 re GPDO	Reference to GPDO
						regarding change of use of farm buildings to dwellings do not apply within the AONB are mentioned in 6.27.	now removed.	removed.
13-46	Ribble Valley Borough Council		6.28		Comment	Refers to "restrictions and criteria" that are presumably within BBGF3 or are these to be developed later?	Comments noted.	Amend Paragraph 5.1.26 (6.28) to read in RVBC Core Strategy and this Neighbourhood Plan
13-47	Ribble Valley Borough Council			BBGF3	Comment	Policy BBGF3 (replacement dwellings) does not appear to take account of the possible loss of character to the AONB resulting from the demolition of traditional buildings (undesignated heritage assets). Also it is unclear how this policy relates to the Core Strategy policies DMH3 Dwellings in the Open Countryside and AONB and DMH4 Conversion of Barns and Other Buildings to Dwellings, with which it shares many elements. Its final criteria regarding meeting "identified local needs" would seem to limit such conversions to affordable only dwellings which may render many sites financially unviable. The terms 'Countryside Settlements' requires further definition as does Isolated Location (e.g. isolated from services/facilities or visually isolated).	Comments noted. All points noted and policy amended accordingly. Remove reference to identified local needs.	Amend Policy BBGF3 accordingly. Glossary to be inserted in submission version.
13-48	Ribble Valley Borough Council	26			Comment	Objective 2 Further consideration is required to statutory duties at 16, 66 and 72 of the Planning (Listed Buildings and Conservation Areas) Act 1990.	Duties in Para 16, 66 and 72 of LB & CA Act fall to the LPA.	No change

Ref.	Consultee	Page	Para.	Policy	Support /	Comments received	Parish Council	Amendments to NP
No.	Name	No.	No.	No.	Object /		Comments	
					Comment			
13-49	Ribble Valley Borough Council			BBGF4	Comment	Policy BBGF4 is entitled 'Protecting Heritage Assets' but the text appears to refer to Designated Heritage Assets only. Further detailed liaison with specialist RVBC staff is recommended relating to various aspects of this policy including the implications of and definition of "preserve and enhance" and to "identified open spaces and views within the conservation area".	Comments noted. Criteria taken from Bolton by Bowland Conservation Area Management Guidelines.	Amend Policy BBGF4 now 3 to replace "preserve" with "conserve" and delete reference to views.
13-50	Ribble Valley Borough Council			BBGF5	Comment	Encouragement of conversion of barns/existing buildings for housing provision in the countryside and Policy BBGF5 'General Design Principles – We would suggest further consideration to the 'optimum viable use' of heritage assets such as, but not limited to, barns within the policy. Furthermore, we would suggest that detailed design guidance on barn conversion accompanies these proposals (and Policy BBGF12), particularly as NPPF emphasises great weight to be given to conservation of cultural heritage within AONBs and the significance of "non-designated heritage assets" which could encompass barns and other agricultural buildings. Further clarification can be sought from specialist bodies such as English Heritage, which we assume have also been consulted on this draft. Also RVBC specialist staff would be available for further liaison. Also we are uncertain as to the intended relationship of items (a) to (e) in the policy to other policies in the Core Strategy. (a) to (e) seem to be stated as the only criteria to be met before approval can be given. In the Core Strategy there are many other considerations	Comments noted and agreed Comments noted	Insert sentence into justification (Para 5.1.26) and policies BBGF2, and 10 relating to HELM Good Practice Guidance on the conversion of Traditional Farm Buildings. Amend wording of Policy BBGF5 to replace "permitted" with "supported" and list all criteria together.

Ref.	Consultee	Page	Para.	Policy	Support /	Comments received	Parish Council	Amendments to NP
No.	Name	No.	No.	No.	Object / Comment		Comments	
						that may come into play in relation to an application e.g. DMG1 and DMG2. Whilst these policies are mentioned in the Technical Evidence section the exact relationship needs more clarity.		
13-51	Ribble Valley Borough Council	29			Comment	Objective 3 Technical evidence section should refer to Core Strategy Key Statement DMI1 Planning Obligations. This specifically relates to Bowland Plan policy BBGF7.	Comments noted. Amend paragraph	Paragraph 5.3.4 and 5.3.5 amended accordingly
13-52	Ribble Valley Borough Council			BBGF6	Comment	We are uncertain as to which planning body this policy is directed toward. We are also uncertain as to whether this is a policy as such but rather a statement of support for other, unstated, bodies' plans and road safety and traffic management? We are also uncertain as to how this could be applied to an application put to us. Are there particular traffic management projects that this statement is referring to?	Comments noted. Delete policy as this is covered in BBGF7	Delete policy BBGF6
13-53	Ribble Valley Borough Council			BBGF7	Comment	As mentioned above Core Strategy Key Statement DMI1 Obligations sets out the Council's priorities in seeking Planning Obligations and these include "Improvements in highway safety". Also within Core Strategy Chapter 8, which contains the above Key Statement, "Transport" is mentioned as an item for obligations negotiation. Possibly there could be a better link to Appendix D item 6 here which sets out the Parish's intentions on local bus services as a Parish Action outside the neighbourhood plan. This relates to the last bullet in the policy.	See 13.51.	See 13-51 Policy amended to refer to Appendix D

Ref.	Consultee	Page	Para.	Policy	Support /	Comments received	Parish Council	Amendments to NP
No.	Name	No.	No.	No.	Object / Comment		Comments	
13-54	Ribble Valley Borough Council			BBGF8	Comment	We are uncertain as to the exact meaning of the final sentence of the policy – further detail would help here on the types of connection intended and also the meaning of "other communications networks".	Comments noted.	Policy amended to delete "and other communication networks"
13-55	Ribble Valley Borough Council			BBGF10	Comment	Item A includes concepts such as "significant periods of time" without defining them. Core strategy policy DMB1 contains a minimum period of marketing. We also have concerns as to how Item B could actually be enforced should any particular site become economically unviable and be used for another purpose. As such it may conflict with DMB1.	Comments noted	Amend Policy in line with Policy DMB1 (six months Delete criteria B Make reference to DMB1
13-56	Ribble Valley Borough Council			BBGF11	Comment	The development of land for a potentially wide variety of employment uses could involve many considerations that go beyond the four elements mentioned in the policy. To aid clarity the relationship of these points to the various relevant Core Strategy policies such as DMB1 would help. It is important that there is no unnecessary duplication of Neighbourhood Plan policies and Core Strategy adopted policies.	Comments noted.	Criteria amended to include "all other relevant policies of this plan and the Ribble Valley Core Strategy."
13-57	Ribble Valley Borough Council			BBGF13	Comment	Bullet 2 seems to state that tourism development can only be located within a converted building and therefore may conflict with Core Strategy policy DMB3.In general this policy seems to us to limit the nature of tourism development. Bullet 1 may also conflict with the same policy. Also what does the word "accommodation" specifically mean in this context? Second paragraph, all bullets points should end with '; and'	Comments noted.	Amend tourism proposals to be in accordance with RVBC criteria. Leave second part in re change of use and amend accordingly

Ref.	Consultee	Page	Para.	Policy	Support /	Comments received	Parish Council	Amendments to NP
No.	Name	No.	No.	No.	Object /		Comments	
					Comment			
13-58	Ribble Valley Borough Council			BBGF14	Comment	In referring to NPPF paras 76 and 77 is it the intention of the Plan to designate the list of spaces as "Local Green Spaces"? If so does it follow Planning Policy Guidance on the subject, for instance have local landowners been specifically consulted on these proposed designations? Also, if such designation is proposed, it would seem that BBGF14 is effectively a list of spaces, or a type of allocation and not a specific policy as such. The intention to designate is made clearer in Appendix D as a Parish Action. The link to this Appendix, or perhaps some of its text would be more usefully placed as explanation of this policy. Site 03 may potentially adversely affect the sense of 'openness' of 2. Stocks Green.	Comments noted. A Neighbourhood Plan is the place for local green spaces to be designated and protected. Include part of Appendix D as justification Site 3 deleted from plan	Amend Policy and table accordingly
13-59	Ribble Valley Borough Council			BBGF15	Comment	There may be some contradiction between this policy and Core Strategy Key Statement EC2 which states that "Proposals that have an adverse impact on existing community facilities would only be permitted as an exception where the proposed development would bring defined and demonstrable benefits". Also it may be difficult to insist on the provision of an alternative site that item a) appears to state. However, it may be worth investigating further as a possible mitigation measure for the loss of a facility.	Comments noted.	Amend policy to bring in line with Policy EC2 of the Core Strategy.
13-60	Ribble Valley Borough Council	37			Comment	Objective 6 – Natural Environment Add Core Strategy policy DME6 Water Management to the list of relevant policies in the Technical Evidence section.	Comments noted.	Amend accordingly

Ref.	Consultee	Page	Para.	Policy	Support /	Comments received	Parish Council	Amendments to NP
No.	Name	No.	No.	No.	Object / Comment		Comments	
						Also it is suggested that the Forest of Bowland AONB Renewable Energy Position Statement be referred to in this section. Also reference should be made to national planning policy guidance (NPPG) on Flood Risk, in particular the sequential and exceptions tests for development within Flood Zones 2 and 3.		Amend accordingly. Policy relating to flood risk deleted (see Environment Agency comments above)
13-61	Ribble Valley Borough Council			BBGF16	Comment	Bullet 3 refers to "Protecting important views" – where are these defined or what criteria will be used to define them? Are they those defined within the Landscape Character Assessment documents referred to within the technical Evidence?	Comments noted. No important views identified in plan. Delete bullet	Delete bullet point refereeing to important views
13-62	Ribble Valley Borough Council			BBGF17	Comment	Fuller reference should be made here to Planning Policy Guidance on flood risk, especially as in earlier parts of the document it was suggested that there are potential housing sites within Flood Zone 3 (see section 6 above). While The Sequential and Exceptions tests are mentioned in Section 6 (6.13) as background information they should be also brought into this policy in some detail. It is assumed that the Environment Agency, the lead flood risk advice body may well have more detailed comments to make on this policy. There may also be issues relating to the effect on visual impact of raising land levels. Further dialogue with RVBC is recommended.	Comments noted. Policy BBGF17 to be deleted – see Environment Agency comment 3-9	Policy BBGF17 deleted
13-63	Ribble Valley Borough Council			BBGF19	Comment	This policy should be reviewed in relation to the AONB Position Statement mentioned above.	Comments noted. Amend as per Environment Agency comments (3 -11) and Forest of	Amend policy accordingly

Ref.	Consultee	Page	Para.	Policy	Support /	Comments received	Parish Council	Amendments to NP
No.	Name	No.	No.	No.	Object /		Comments	
					Comment			
							Bowland AONB	
							comment (20-94) to	
							include hydro electric	
13-64	Ribble Valley	44			Comment	Appendix A - Should contain reference to the RVBC	Comments noted.	Amend Appendix A
	Borough					Local Housing Needs document as an important	Include Housing	
	Council					technical source (see also 6.9 above).	Needs Survey in	
							Appendix A	
14-65	Diane Matthews	16	4.17 & 4.18		Comment	Firstly, paragraph 4.17 is ambiguous. The comment 'There is inadequate parking provision within Holden, and it is debatable in Tosside and Holden;' does not make sense. More important however is the inclusion of a parking need in Holden at all. It should be remembered that extensive consultations and surveys took place in Holden to contribute to the neighbourhood plan and these were accepted by the Steering Group as a valid contribution to the formation of the plan. The comprehensive view of Holden residents was that additional public parking was definitely not wanted since this would worsen the problem of the unwelcome increase in traffic now passing through the village. The circulated notes from the Holden Meeting of 21st August specifically refer to there being no "wish to have a public car park in village and that vehicles visiting the nursery should be parked within the nursery curtilage." This on street parking issue connected with Holden Clough Nursery was already being dealt with by the Borough.	See 7.15	See 7.15

Ref.	Consultee	Page	Para.	Policy	Support /	Comments received	Parish Council	Amendments to NP
No.	Name	No.	No.	No.	Object /		Comments	
					Comment			
						If the overwhelming opinion of Holden residents is to be reflected in the plan, which I understood was indeed the objective, I would suggest that the statement that there is inadequate parking provision in Holden is deleted from Para 4.17. Therefore, it follows that in Para 4.18 under suggested actions, the proposal to "Support improvements to car parking provision in villages." is far too broad and should refer to the specific villages where this need has been identified. This should certainly not include Holden.		
14-66	Diane Matthews	29	6.39 & 6.40		Comment	The observation in Local Evidence that there is inadequate parking provision in Holden is extremely misleading and again does not reflect the views of Holden residents who have been consulted extremely thoroughly. There is no wish to extend car parking provision in Holden as this will inevitably worsen the unwelcome increase in traffic now passing through the village. Residents are more than happy for walkers to pass through the hamlet using the existing network of paths but object strongly to the suggestion of a public parking provision which would encourage the use of Holden as the starting point for such walks and thus destroy the peaceful nature of the hamlet which is core to what makes it attractive in the first place. The circulated notes from the Holden Meeting of 21st August specifically refer to there being no "wish to have a public car park in village and that vehicles visiting the nursery should be parked within the nursery curtilage." The residents' concerns regarding	See 7.16	See 7.16

Ref.	Consultee	Page	Para.	Policy	Support /	Comments received	Parish Council	Amendments to NP
No.	Name	No.	No.	No.	Object /		Comments	
					Comment			
						on road parking connected with visitors to Holden Clough nursery are the subject of planning processes within the Borough. If the overwhelming opinion of the Holden residents is to be reflected in the Plan, which I understood was indeed the objective, I would request that the statement that "there is inadequate parking provision in Holden" is deleted from Para 6.39. Therefore, it follows that in Para 6.40 under suggested actions, the proposal to "Support improvements to car parking in villages" is far too broad and I would request that it be modified to refer to the specific villages where the residents have identified this need. This should certainly not include Holden. Returning to Para 6.39, I fail to see how "the lack of roadside footpaths in villages" can be addressed without ruining the character of both Holden and Bolton by Bowland. It was my understanding from the workshop notes that there was some interest in roadside footpaths between villages, but not within the villages. If I am correct, I would request the wording be modified to read " of roadside footpaths in between villages." Similarly, in Para 6.40 under suggested actions, I would request the wording be modified to read " of		
14-67	Diane	52	6		Comment	roadside footpaths in between villages." The extensive consultations in Holden on the issue of	See 7.17	See 7.17
14-07	Matthews] 32			Comment	roads were extremely clear that there was no wish to	Jee /.1/	JEE /.1/
	iviattiiews					increase the size of the road from Copy Nook to		

Ref.	Consultee	Page	Para.	Policy	Support /	Comments received	Parish Council	Amendments to NP
No.	Name	No.	No.	No.	Object /		Comments	
					Comment			
						Holden. It was strongly felt that to do so would very		
						seriously detract from the attractive rural nature of		
						the area. This view was expressed in the circulated		
						notes from the Holden Meeting of 21st August which		
						said "It was strongly agreed that widening the lane		
						was not something that was desirable and would		
						impact adversely on the character of Holden village."		
						The question of asking to have the lane widened was		
						also put in the Holden View questionnaire and 75%		
						were of the opinion that widening would impact		
						adversely on the character of Holden village and the		
						visual aspect of entry into it. Additionally, a significant		
						number thought that widening would increase the		
						current problem regarding excessive speed on this		
						section of road. There is much concern about the		
						volume and speed of traffic now using this and other		
						roads in the village but this issue has to be addressed		
						by other means. There are several possibilities, which		
						have been identified, and I note that this issue has		
						been addressed in Policy BBGF6 and F7.		
						I would therefore suggest that the words "too small		
						for the current traffic volumes" rather implies that		
						widening is needed. I request that the above first		
						paragraph be modified to read as follows: -		
						The consultation workshops indicated a strong feeling		
						from Holden residents and other locals that the		
						attractive dry stone walled lane from Copy Nook to		
						Holden intended for local and farming traffic is now		
						having to cope with vast amounts of leisure traffic		
						either carrying bikers to Gisburn Forest or visitors to		

Ref.	Consultee	Page	Para.	Policy	Support /	Comments received	Parish Council	Amendments to NP
No.	Name	No.	No.	No.	Object / Comment		Comments	
						the Holden Clough restaurant, a purpose for which it was never intended and one for which it is extremely unsuitable. This has been communicated		
15-68	Lancashire County Council	23	6.17		Comment	Lancashire County Council (LCC) is responsible for planning the provision of school places. Consideration is given to the influences on local population change, including the birth rate, inward and outward migration and the location of new and proposed housing developments. The reduction in capital funding, being made available to LCC, means that the need to seek contributions from housing developers, where the development is expected to impact upon school places, may increase. LCC measures the impact of each development on the surrounding schools, where the expected number of pupils from the new development exceeds the available places in local schools, a contribution towards the expansion of an existing school or the building of a new school, may be sought. An additional issue for LCC is the lack of suitable sites for the provision of additional school places. LCC will work closely with the local planning authority to identify suitable sites through the site allocation process. Whilst the growth in pupils is currently impacting on the primary school sector, this growth will move into the secondary sector.	Comments noted	No change

Ref.	Consultee	Page	Para.	Policy	Support /	Comments received	Parish Council	Amendments to NP
No.	Name	No.	No.	No.	Object / Comment		Comments	
15-69	Lancashire County Council			BBGF5	Support	The Lead Local Flood Authority is pleased to see the inclusion of the following policy in relation to flood risk in the Bolton with Bowland and Gisburn Forest Draft Neighbourhood Plan: Policy BBGF5 General Design Principles H) Use of Sustainable Drainage Systems	Comments noted	No Change
15-70	Lancashire County Council			BBGF17	Support	The Lead Local Flood Authority is pleased to see the inclusion of the following policy in relation to flood risk in the Bolton with Bowland and Gisburn Forest Draft Neighbourhood Plan: Policy BBGF17 Flooding	Comments noted	No Change
15-71	Lancashire County Council			BBGF18	Support	The Lead Local Flood Authority is pleased to see the inclusion of the following policy in relation to flood risk in the Bolton with Bowland and Gisburn Forest Draft Neighbourhood Plan: Policy BBGF18 Water Management and Surface Water Run-off	Comments noted	No Change
15-72	Lancashire County Council				Comment	Local sources of flooding and sustainable drainage systems are reflected within the Bolton with Bowland and Gisburn Forest Draft Neighbourhood Plan. It is considered that the policies contained within the Bolton with Bowland and Gisburn Forest Draft Neighbourhood Plan are in general conformity with National Planning Policy Framework (NPPF) (Core Planning Principles Section 17) and the Planning Practice Guidance as well as the Ribble Valley Core Strategy 2008 – 2028 (Key Statement EN3: Sustainable Development and Climate Change and Policy DME6: Water Management).	Comments noted	No change

Ref.	Consultee	Page	Para.	Policy	Support /	Comments received	Parish Council	Amendments to NP
No.	Name	No.	No.	No.	Object / Comment		Comments	
16-73	Coal Authority					As you will be aware the proposed neighbourhood area is outside of the defined coalfield and therefore The Coal Authority has no specific comments to make on the Neighbourhood Plan.	Comments noted	No change
17-74	Tosside Community Link				Support	I am writing on behalf of the 13 local residents who are the elected Trustees of Tosside Community Link (TCL), a charity that provides a framework for all local voluntary groups to work together for the benefit of the community. It provides a venue, the community hall, for the operation of events and services for the community. TCL fully support the current initiatives in Tosside i.e. a) The application for the funding of a study into the possibility of a district heating system using biomass or ground source heat pumps and some form of electricity generation for the benefit of the community. b) The feasibility study that is being undertaken to find a way to use Church Acre for the benefit of the community. A community-led mixed development of homes would help satisfy local needs for housing and also help to regenerate Tosside. We are very clear that the Neighbourhood Plan is extremely important in obtaining widespread support for the implementation of these projects, particularly for Church Acre. A number of recent local meetings have demonstrated this support. Accordingly, we have worked with Tosside Parochial Church Council (PCC), who own Church Acre and have agreed that both	Comments noted	No change

Ref.	Consultee	Page	Para.	Policy	Support /	Comments received	Parish Council	Amendments to NP
No.	Name	No.	No.	No.	Object / Comment		Comments	
						organisations would like the following changes made to the draft Neighbourhood Plan (NP): -		
17-75	Tosside Community Link	16	4.19		Comment	This para does not help to sell houses although we can see why you are making the point to get broadband. According to AA Route Planner the longest time for a journey to Leeds or Manchester is 1hr 22minutes so doubling this it is under 3 hours not 2-4 hours. Could this para be reworded to exclude this reference, preferably by deleting the sentence "This location comescommuting times".	Comments noted amend paragraph	Paragraph 4.19 (now 3.19) amended to remove "of Manchester and Leeds being between two and four hours daily commuting times"
17-76	Tosside Community Link	22	6.18 new para		Comment	(this means all following para numbers need to be changed) - Similar paragraphs to Bolton by Bowland on consultation meetings (see 6.12 to 6.17) should be introduced regarding Tosside. Our suggestion is to insert prior to Policy BBGF1 the following: - "para 6.18 - A possible housing site has been identified in Tosside which could be used to satisfy local housing needs and with the appropriate mix of affordable and open market homes could regenerate the village. A consultation event was held to discuss the idea of a community led development of this site which is known as Church Acre and to see whether the community supported this development. The meeting was attended by 40 people and there was overwhelming support for this development."	Comments noted. Include new Para 6.18 & 6.19	Insert new paragraphs (now 5.1.22 and 5.1.23) as follows: "In the case of future housing development in Tosside, a possible site has been identified which could be used to satisfy local housing needs, and with the appropriate mix of affordable and open market homes could regenerate the village." "A consultation event was held to discuss the idea of a community-led development of this site which is known as Church

Ref.	Consultee	Page	Para.	Policy	Support /	Comments received	Parish Council	Amendments to NP
No.	Name	No.	No.	No.	Object / Comment		Comments	
								Acre, and to see whether the community supported this development. The meeting was attended by 40 residents, and there was overwhelming support from the community."
17-77	Tosside Community Link	22		BBGF1	Comment	Change last sentence to read "Development in Tosside on the preferred site will be limited to a reasonable density consistent with making the project viable as a community led project". (I.e. We do not want to limit the number at this stage. Previous plans of 12 dwellings did not use all of the available land)	Comment noted.	Amend final sentence of Policy BBGF1 as follows: "Development in Tosside will be supported for up to 12 dwellings of an appropriate density consistent with the context of the surrounding area."
17-78	Tosside Community Link	35	6.53		Comment	We suggest that the last sentence should read "The main additional amenity suggested was playground/sports area/park/picnic area in Bolton by Bowland." The key actions from the Tosside workshop included "build small park/playground" and in the Miracle Box under community facilities "playground, outdoor sports area and allotments". No-one raised this point at the latest consultation meeting and as it could impinge on the viability of the development of Church Acre, which is the main priority, we would prefer the reference to Tosside be excluded. During further consultations with the community we will be	Comments noted.	Amend paragraph 6.53 (now 5.5.2) to remove reference at the end of third bullet to Bolton by Bowland and Tosside.

Ref.	Consultee	Page	Para.	Policy	Support /	Comments received	Parish Council	Amendments to NP
No.	Name	No.	No.	No.	Object / Comment		Comments	
						able to judge the strength of opinion for these facilities and consider whether the Plantation Woodland or some part of Church Acre should be used.		
17-79	Tosside Community Link	39	6.63		Comment	The study, which is supported by Tosside residents, may recommend the installation of wind turbines and/or solar PV arrays. The electricity generated could be sold to an energy supplier so that the community benefits from this sale in terms of cash not necessarily electricity. If this is agreed a new business could be set up to run it but business is not mentioned in the current NP. We suggest 6.63 should read "This Neighbourhood Plan supports and encourages the installation of all forms of micro and small renewable energy systems to generate heat and power, subject to any new building being cited in the landscape in a sensitive and appropriate manner" If you feel that micro and small needs to be defined we suggest you use the wording in the Forest of Bowland AONB position statement dated April 2011 para 3.2.	Comments noted.	Policy BBGF19 amended to include micro hydropower as detailed in Forest of Bowland AONB position statement.
17-80	Tosside Community Link	40	6.64		Comment	we suggest this is deleted as it is covered in 6.63 above but the following could be inserted in its place "Collective action to reduce, purchase and manage energy is supported to both save money and reduce our carbon footprint"	Comments noted.	Amend paragraph 6.64 (now 5.6.11) to read "Collective action to reduce, purchase and manage energy is supported to both save money and reduce our carbon footprint"

Ref.	Consultee	Page	Para.	Policy	Support /	Comments received	Parish Council	Amendments to NP
No.	Name	No.	No.	No.	Object /		Comments	
					Comment			
17-81	Tosside Community Link	40		BBGF19	Comment	Renewable Energy. As written it only addresses wind energy and is in line with the FOB position statement para 4.4 We suggest that as far as Tosside is concerned we do not expect to be installing hydro or anaerobic digestion systems in the area but the other items in the AONB position statement should be included. Alternatively, a much shorter policy could be written repeating what has been suggested above in 6.63 and 6.64.	Comments noted. Policy amended in line with RVBC and EA comments.	Policy BBGF19 amended
17-82	Tosside Community Link	42	Map 2			As drawn, we are very happy with the settlement boundary as it includes Church Acre. However, our understanding is that Church Acre is not within the current settlement boundary. In order that planning permission for homes on Church Acre may more easily be obtained we would like some reference made to extending the settlement boundary to include Church Acre somewhere in the NP. Our suggestion is to insert, perhaps as a new para 6.20 after our suggested new para 6.19, "The settlement boundary for Tosside should be extended to include the area marked in red in Map 2. "We understand that Bolton by Bowland would also like to extend their settlement boundary and may also want this kind of statement. b) Page 42 Map 2 – This shows the Settlement Boundary including Church Acre but excluding the part of the settlement in Craven so we believe the boundary shown is incorrect. This might be by design but using red for the boundary and red for the new housing site is far from clear so we suggest the settlement boundary should be marked in a	Comments noted. Tosside settlement boundary to be amended and housing allocation included outside the boundary in line with RVBC comments	Settlement Boundaries on Maps amended.

Ref.	Consultee	Page	Para.	Policy	Support /	Comments received	Parish Council	Amendments to NP
No.	Name	No.	No.	No.	Object /		Comments	
					Comment			
						contrasting colour. This could be described on Map 2 as "Current Settlement Boundary" to fit in with the note in 8a) above c) Page 42 Map 2 – This should be revised to extend the red colour which defines the housing site to include the almost triangular piece of land which is above the Old School House.		
18-83	Lisette Bradshaw	16	4.17 & 4.18		Comment	Firstly, paragraph 4.17 is ambiguous. The comment 'There is inadequate parking provision within Holden, and it is debatable in Tosside and Holden;' does not make sense. More important however is the inclusion of a parking need in Holden at all. It should be remembered that extensive consultations and surveys took place in Holden to contribute to the neighbourhood plan and these were accepted by the Steering Group as a valid contribution to the formation of the plan. The comprehensive view of Holden residents was that additional public parking was definitely not wanted since this would worsen the problem of the unwelcome increase in traffic now passing through the village. The circulated notes from the Holden Meeting of 21st August specifically refer to there being no "wish to have a public car park in village and that vehicles visiting the nursery should be parked within the nursery curtilage." This on street parking issue connected with Holden Clough Nursery was already being dealt with by the Borough. If the overwhelming opinion of Holden residents is to be reflected in the plan, which I understood was	See 7.15	See 7.15

Ref.	Consultee	Page	Para.	Policy	Support /	Comments received	Parish Council	Amendments to NP
No.	Name	No.	No.	No.	Object /		Comments	
					Comment			
						indeed the objective, I would suggest that the statement that there is inadequate parking provision in Holden is deleted from Para 4.17. Therefore, it follows that in Para 4.18 under suggested actions, the proposal to "Support improvements to car parking provision in villages." is far too broad and should refer to the specific villages where this need has been identified. This should certainly not include		
10.04	Lincoln	20	6.20			Holden.	C 7.16	Can 7.46
18-84	Lisette Bradshaw	29	6.39 & 6.40			The observation in Local Evidence that there is inadequate parking provision in Holden is extremely misleading and again does not reflect the views of Holden residents who have been consulted extremely thoroughly. There is no wish to extend car parking provision in Holden as this will inevitably worsen the unwelcome increase in traffic now passing through the village. Residents are more than happy for walkers to pass through the hamlet using the existing network of paths but object strongly to the suggestion of a public parking provision which would encourage the use of Holden as the starting point for such walks and thus destroy the peaceful nature of the hamlet which is core to what makes it attractive in the first place. The circulated notes from the Holden Meeting of 21st August specifically refer to there being no "wish to have a public car park in village and that vehicles visiting the nursery should be parked within the nursery curtilage." The residents' concerns regarding on road parking connected with visitors to Holden	See 7.16	See 7.16

Ref.	Consultee	Page	Para.	Policy	Support /	Comments received	Parish Council	Amendments to NP
No.	Name	No.	No.	No.	Object /		Comments	
					Comment			
						Clough nursery are the subject of planning processes		
						within the Borough.		
						If the overwhelming opinion of the Holden residents is		
						to be reflected in the Plan, which I understood was		
						indeed the objective, I would request that the		
						statement that "there is inadequate parking provision		
						in Holden" is deleted from Para 6.39.		
						Therefore, it follows that in Para 6.40 under suggested		
						actions, the proposal to "Support improvements to		
						car parking in villages" is far too broad and I would		
						request that it be modified to refer to the specific		
						villages where the residents have identified this need.		
						This should certainly not include Holden.		
						Returning to Para 6.39, I fail to see how "the lack of		
						roadside footpaths in villages" can be addressed		
						without ruining the character of both Holden and		
						Bolton by Bowland. It was my understanding from the		
						workshop notes that there was some interest in		
						roadside footpaths between villages, but not within the villages. If I am correct, I would request the		
						wording be modified to read		
						" of roadside footpaths in between villages."		
						Similarly, in Para 6.40 under suggested actions, I		
						would request the wording be modified to read " of		
						roadside footpaths in between villages."		
18-85	Lisette	52	6			The extensive consultations in Holden on the issue of	See 7.17	See 7.17
	Bradshaw					roads were extremely clear that there was no wish to		
						increase the size of the road from Copy Nook to		
						Holden. It was strongly felt that to do so would very		
						seriously detract from the attractive rural nature of		

Ref.	Consultee	Page	Para.	Policy	Support /	Comments received	Parish Council	Amendments to NP
No.	Name	No.	No.	No.	Object /		Comments	
					Comment			
						the area. This view was expressed in the circulated		
						notes from the Holden Meeting of 21st August which		
						said "It was strongly agreed that widening the lane		
						was not something that was desirable and would		
						impact adversely on the character of Holden village."		
						The question of asking to have the lane widened was		
						also put in the Holden View questionnaire and 75%		
						were of the opinion that widening would impact		
						adversely on the character of Holden village and the		
						visual aspect of entry into it. Additionally, a significant		
						number thought that widening would increase the		
						current problem regarding excessive speed on this		
						section of road. There is much concern about the		
						volume and speed of traffic now using this and other		
						roads in the village but this issue has to be addressed		
						by other means. There are several possibilities, which		
						have been identified, and I note that this issue has		
						been addressed in Policy BBGF6 and F7.		
						I would therefore suggest that the words "too small		
						for the current traffic volumes" rather implies that		
						widening is needed. I request that the above first		
						paragraph be modified to read as follows: -		
						The consultation workshops indicated a strong feeling		
						from Holden residents and other locals that the		
						attractive dry stone walled lane from Copy Nook to		
						Holden intended for local and farming traffic is now		
						having to cope with vast amounts of leisure traffic		
						either carrying bikers to Gisburn Forest or visitors to		
						the Holden Clough restaurant, a purpose for which it		

Ref.	Consultee	Page	Para.	Policy	Support /	Comments received	Parish Council	Amendments to NP
No.	Name	No.	No.	No.	Object /		Comments	
					Comment			
						was never intended and one for which it is extremely unsuitable. This has been communicated		
19-86	United Utilities				Comment	We have reviewed your consultation documents and have no comments to make at this stage, but wish to be included in further consultations and where necessary, the development of your future growth plans and supporting policies, to ensure we can facilitate the delivery of the necessary sustainable infrastructure in line with your delivery targets, whilst safeguarding our service to customers.	Comments noted	No change
20-87	Forest of Bowland AONB		4.21		Comment	"There was support for promoting tourism and developing local businesses, including through the conversion of old or unused building, where it conserves and enhances local landscape character."	Comments noted. Amend accordingly	Amend paragraph 4.21 (now 3.21) to read "There was support for promoting tourism and developing local businesses, including through conversion of old or unused buildings in appropriate ways, where it preserves and enhances local landscape character."
20-88	Forest of Bowland AONB		6.25		Comment	Suggest replacement of paragraph to: "The Forest of Bowland AONB Partnership recognises the need to maintain resilient and sustainable communities within the area. Sensitive re-use or conversion of a group of buildings in a more isolated	Comments noted. Amend accordingly	Paragraph 6.25 (now 5.1.30) replaced as proposed.

Ref.	Consultee	Page	Para.	Policy	Support /	Comments received	Parish Council	Amendments to NP
No.	Name	No.	No.	No.	Object /		Comments	
					Comment			
						location (such as a farmstead) could be supported by the AONB, particularly where a development would help retain an important building or feature within the landscape and/or conserve and enhance landscape character." Policy wording for Policy 3 may need to be amended to reflect the above?		
20-89	Forest of Bowland AONB			BBGF5	Comment	The designated area of Bolton by Bowland and Gisburn Forest has a distinctive local landscape character In seeking to conserve and enhance the character and unique identity of the area, all development will take account of the following:	Comments noted. Amend accordingly	Policy BBGF5 amended as proposed.
20-90	Forest of Bowland AONB			BBGF7	Comment	In looking to implement highway improvement schemes and traffic calming measures within the designated area, the AONB would recommend these schemes avoid creating a "suburbanising" effect on the character of the villages and wider countryside (e.g. proliferation of painted lines, kerbing, signage clutter, speed humps etc.). A stated intention in this policy "to ensure schemes will conserve and enhance landscape character of the designated area" would be welcomed. Northumberland Coast AONB has assisted the community in Bamburgh to address traffic calming and parking issues whilst avoiding the above effects. I can get details of this project if this would be of interest to the Parish Council.	Comments noted. Include statement in policy BBGF7	Policy BBGF7 amended to include proposed statement as follows: "to ensure schemes will conserve and enhance landscape character of the designated area"

Ref.	Consultee	Page	Para.	Policy	Support /	Comments received	Parish Council	Amendments to NP
No.	Name	No.	No.	No.	Object / Comment		Comments	
20-91	Forest of Bowland AONB			BBGF8	Comment	Suggest minor amendments to wording as below: The development of new high-speed broadband and mobile infrastructure to serve the Parish will be supported, where it is sympathetically designed and significant landscape and visual effects have been adequately mitigated.	Comments noted. Amend Policy	Amend Policy BBGF8 as proposed.
20-92	Forest of Bowland AONB			BBGF9	Comment	Suggest minor amendments to wording as below: "Linkages to wildlife corridors and <i>actions to promote biodiversity conservation</i> along routes to support local biodiversity objectives"	Comments noted. Amend Policy	Amend Policy BBGF9 as proposed.
20-93	Forest of Bowland AONB			BBGF16	Comment	Suggest minor amendments to wording as below: "Using appropriate local building materials, which respect the building vernacular of existing settlements."	Comments noted. Amend Policy	Amend Policy BBGF16 as proposed.
20-94	Forest of Bowland AONB			BBGF19	Comment	A reference to the Forest of Bowland AONB Renewable Energy Position Statement 2011 would be welcomed somewhere in this section.	Comments noted.	Amend section to include reference to Forest of Bowland AONB Renewable Energy Position Statement 2011
21-95	Jeremy Holmes	16	4.17 & 4.18		Comment	Firstly, paragraph 4.17 is ambiguous. The comment 'there is inadequate parking provision within Holden, and it is debatable in Tosside and Holden;' does not make sense. More important however is the inclusion of a parking need in Holden at all. It should be remembered that extensive consultations and surveys took place in Holden to contribute to the neighbourhood plan and these were accepted by the Steering Group as a valid contribution to the formation of the plan.	See 7.15	See 7.15

Ref.	Consultee	Page	Para.	Policy	Support /	Comments received	Parish Council	Amendments to NP
No.	Name	No.	No.	No.	Object / Comment		Comments	
						The comprehensive view of Holden residents was that additional public parking was definitely not wanted since this would worsen the problem of the unwelcome increase in traffic now passing through the village. The circulated notes from the Holden Meeting of 21st August specifically refer to there being no "wish to have a public car park in village and that vehicles visiting the nursery should be parked within the nursery curtilage." This on street parking issue connected with Holden Clough Nursery was already being dealt with by the Borough. If the overwhelming opinion of Holden residents is to be reflected in the plan, which I understood was indeed the objective, I would suggest that the statement that there is inadequate parking provision in Holden is deleted from Para 4.17. Therefore, it follows that in Para 4.18 under suggested actions, the proposal to "Support improvements to car parking provision in villages." is far too broad and should refer to the specific villages where this need has been identified. This should certainly not include Holden		
21-96	Jeremy Holmes	29	6.39 & 6.40		Comment	The observation in Local Evidence that there is inadequate parking provision in Holden is extremely misleading and again does not reflect the views of Holden residents who have been consulted extremely thoroughly. There is no wish to extend car parking provision in Holden as this will inevitably worsen the unwelcome increase in traffic now passing through the village. Residents are more than happy for walkers	See 7.16	See 7.16

Parish Council Amendments to NP
Comments
et using the existing network gly to the suggestion of a which would encourage the ting point for such walks and I nature of the hamlet which attractive in the first place. In the Holden Meeting of 21st to there being no "wish to village and that vehicles d be parked within the esidents' concerns regarding ed with visitors to Holden subject of planning processes ion of the Holden residents is in, which I understood was build request that the nadequate parking provision in Para 6.39. in Para 6.40 under suggested to car parking in villages" is I request that it be modified lages where the residents I This should certainly not fail to see how "the lack of fages" can be addressed acter of both Holden and
ertina in the state of the stat

Ref.	Consultee	Page	Para.	Policy	Support /	Comments received	Parish Council	Amendments to NP
No.	Name	No.	No.	No.	Object /		Comments	
					Comment			
						workshop notes that there was some interest in		
						roadside footpaths between villages, but not within		
						the villages. If I am correct, I would request the		
						wording be modified to read		
						" of roadside footpaths in between villages."		
						Similarly, in Para 6.40 under suggested actions, I		
						would request the wording be modified to read " of		
						roadside footpaths in between villages."		
21-97	Jeremy	52	6			The extensive consultations in Holden on the issue of	See 7.17	See 7.17
	Holmes					roads were extremely clear that there was no wish to		
						increase the size of the road from Copy Nook to		
						Holden. It was strongly felt that to do so would very		
						seriously detract from the attractive rural nature of		
						the area. This view was expressed in the circulated		
						notes from the Holden Meeting of 21st August which		
						said "It was strongly agreed that widening the lane		
						was not something that was desirable and would		
						impact adversely on the character of Holden village."		
						The question of asking to have the lane widened was		
						also put in the Holden View questionnaire and 75%		
						were of the opinion that widening would impact		
						adversely on the character of Holden village and the		
						visual aspect of entry into it. Additionally, a significant		
						number thought that widening would increase the		
						current problem regarding excessive speed on this		
						section of road. There is much concern about the		
						volume and speed of traffic now using this and other		
						roads in the village but this issue has to be addressed		
						by other means. There are several possibilities, which		

Ref.	Consultee	Page	Para.	Policy	Support /	Comments received	Parish Council	Amendments to NP
No.	Name	No.	No.	No.	Object / Comment		Comments	
						have been identified, and I note that this issue has been addressed in Policy BBGF6 and F7. I would therefore suggest that the words "too small for the current traffic volumes" rather implies that widening is needed. I request that the above first paragraph be modified to read as follows: - The consultation workshops indicated a strong feeling from Holden residents and other locals that the attractive dry stone walled lane from Copy Nook to Holden intended for local and farming traffic is now having to cope with vast amounts of leisure traffic either carrying bikers to Gisburn Forest or visitors to the Holden Clough restaurant, a purpose for which it was never intended and one for which it is extremely unsuitable. This has been communicated		
22-98	Johnathan Dickinson	21	6.14		Comment	The proposal to develop site 3 is opposed by a large majority of residents. In those circumstances it beggars belief that it has been included in a 'neighbourhood' plan. The creators of the plan appear to have disregarded the wishes of the community and bowed to pressures exerted by the landowner. The plan doesn't explain why site 3's inclusion is justified despite it being contrary to the wishes of the majority. Site 3 is in the heart of the village, adjacent to the historical village green. It is rich in wildlife and home to a variety of species. Any development of site 3	Comments noted. Site 3 to be deleted from Plan	Site 3 to be deleted from Plan

Ref.	Consultee	Page	Para.	Policy	Support /	Comments received	Parish Council	Amendments to NP
No.	Name	No.	No.	No.	Object /		Comments	
					Comment			
						would result in a blot on a beautiful landscape and do irreparable damage to our largely unspoilt village. If the purpose of a neighbourhood plan is to give residents a meaningful say in planning decisions which affect them, this plan purports to ignore the community's local knowledge and understanding of its own needs. Preferring instead to reflect the demands of a landowner who wouldn't be able to get permission for development of site 3 under any other circumstances. In our view the deal struck with the landowner renders the plan lacking in credibility and integrity. We will not be supporting this plan in the referendum. The decision of the residents of the Sawley ward to opt out of inclusion in the plan seems, with hindsight, to have been sensible. Anyone in favour of this plan is voting for a pointless and lasting destruction of the natural environment.		
23-99	Michael Heyworth	23	6.17	BBGF2	Comment	What is affordable housing in a property hotspot? Isn't there a risk that the prominent position of Plot 1 on the approach to the village will shout 'housing estate with up to 6 properties?	Comments noted. Affordable housing definition in NPPF. Properties will be designed to reflect the character and vernacular of Bolton by Bowland Conservation Area.	No change
24-100	Tony Barker	21 & 22	6.14 & 6.15	BBGF1	Object	I will not support a plan with site 3 included	Comments noted. Site 3 to be deleted from Plan	Site 3 deleted

Ref.	Consultee	Page	Para.	Policy	Support /	Comments received	Parish Council	Amendments to NP
No.	Name	No.	No.	No.	Object / Comment		Comments	
25-101	Karen Barker	21 & 22	6.14 & 6.15	BBGF1	Object	Site 3 was clearly unpopular, therefore leaving the door open is not reflecting the wishes of the community. The area should be a protected green space.	Comments noted. Site 3 to be deleted from Plan	Site 3 deleted.
26-102	Ann Groves	24	6.22		Comment	Wording 'in very exceptional circumstances' seems rather extreme. Could it just say will be considered?	Comments noted. See 13-44 above (RVBC comments) Noted.	Amend paragraph to define exceptional circumstance in accordance with RVBC policies.
27-103	C Walmsley	16	4.17 & 4.18		Object	Firstly, paragraph 4.17 is ambiguous. The comment 'there is inadequate parking provision within Holden, and it is debatable in Tosside and Holden;' does not make sense. More important however is the inclusion of a parking need in Holden at all. It should be remembered that extensive consultations and surveys took place in Holden to contribute to the neighbourhood plan and these were accepted by the Steering Group as a valid contribution to the formation of the plan. The comprehensive view of Holden residents was that additional public parking was definitely not wanted since this would worsen the problem of the unwelcome increase in traffic now passing through the village. The circulated notes from the Holden Meeting of 21st August specifically refer to there being no "wish to have a public car park in village and that vehicles visiting the nursery should be parked within the nursery curtilage." This on street parking issue connected with Holden Clough Nursery was already being dealt with by the Borough.	See 7.15	See 7.15

Ref.	Consultee	Page	Para.	Policy	Support /	Comments received	Parish Council	Amendments to NP
No.	Name	No.	No.	No.	Object /		Comments	
					Comment			
						If the overwhelming opinion of Holden residents is to be reflected in the plan, which I understood was indeed the objective, I would suggest that the statement that there is inadequate parking provision in Holden is deleted from Para 4.17. Therefore, it follows that in Para 4.18 under suggested actions, the proposal to "Support improvements to car parking provision in villages." is far too broad and should refer to the specific villages where this need has been identified. This should certainly not include Holden.		
27-104	C Walmsley	29	6.39 & 6.40		Comment	There is no available land in the village (Holden) for a car park. The road (1-5) Brookside is privately owned. Road outside my address is owned by me and is on my deeds. The observation in Local Evidence that there is inadequate parking provision in Holden is extremely misleading and again does not reflect the views of Holden residents who have been consulted extremely thoroughly. There is no wish to extend car parking provision in Holden as this will inevitably worsen the unwelcome increase in traffic now passing through the village. Residents are more than happy for walkers to pass through the hamlet using the existing network of paths but object strongly to the suggestion of a public parking provision which would encourage the use of Holden as the starting point for such walks and thus destroy the peaceful nature of the hamlet which is core to what makes it attractive in the first place. The circulated notes from the Holden Meeting of 21st	See 7.16	See 7.16

Ref.	Consultee	Page	Para.	Policy	Support /	Comments received	Parish Council	Amendments to NP
No.	Name	No.	No.	No.	Object /		Comments	
					Comment			
					Comment	August specifically refer to there being no "wish to have a public car park in village and that vehicles visiting the nursery should be parked within the nursery curtilage." The residents' concerns regarding on road parking connected with visitors to Holden Clough nursery are the subject of planning processes within the Borough. If the overwhelming opinion of the Holden residents is to be reflected in the Plan, which I understood was indeed the objective, I would request that the statement that "there is inadequate parking provision in Holden" is deleted from Para 6.39. Therefore, it follows that in Para 6.40 under suggested actions, the proposal to "Support improvements to car parking in villages" is far too broad and I would request that it be modified to refer to the specific villages where the residents have identified this need. This should certainly not include Holden. Returning to Para 6.39, I fail to see how "the lack of roadside footpaths in villages" can be addressed without ruining the character of both Holden and Bolton by Bowland. It was my understanding from the workshop notes that there was some interest in roadside footpaths between villages, but not within the villages. If I am correct, I would request the wording be modified to read		
						without ruining the character of both Holden and Bolton by Bowland. It was my understanding from the workshop notes that there was some interest in roadside footpaths between villages, but not within		

Ref.	Consultee	Page	Para.	Policy	Support /	Comments received	Parish Council	Amendments to NP
No.	Name	No.	No.	No.	Object /		Comments	
					Comment			
						Similarly, in Para 6.40 under suggested actions, I		
						would request the wording be modified to read " of		
						roadside footpaths in between villages ."		
27-105	C Walmsley	52	6		Comment	A Give Way sign at the entrance to Holden Lane	See 7.17	See 7.17
						(alongside Copy Nook Hotel) and the same in the		
						direction of Copy Nook at the at the only place where		
						it is easy to pass.		
						The extensive consultations in Holden on the issue of		
						roads were extremely clear that there was no wish to		
						increase the size of the road from Copy Nook to		
						Holden. It was strongly felt that to do so would very		
						seriously detract from the attractive rural nature of		
						the area. This view was expressed in the circulated		
						notes from the Holden Meeting of 21st August which		
						said "It was strongly agreed that widening the lane		
						was not something that was desirable and would		
						impact adversely on the character of Holden village."		
						The question of asking to have the lane widened was		
						also put in the Holden View questionnaire and 75%		
						were of the opinion that widening would impact		
						adversely on the character of Holden village and the		
						visual aspect of entry into it. Additionally, a significant		
						number thought that widening would increase the		
						current problem regarding excessive speed on this		
						section of road. There is much concern about the		
						volume and speed of traffic now using this and other		
						roads in the village but this issue has to be addressed		
						by other means. There are several possibilities, which		
						have been identified, and I note that this issue has		
						been addressed in Policy BBGF6 and F7.		

Ref.	Consultee	Page	Para.	Policy	Support /	Comments received	Parish Council	Amendments to NP
No.	Name	No.	No.	No.	Object /		Comments	
					Comment			
						I would therefore suggest that the words "too small for the current traffic volumes" rather implies that widening is needed. I request that the above first paragraph be modified to read as follow: - The consultation workshops indicated a strong feeling from Holden residents and other locals that the attractive dry stone walled lane from Copy Nook to Holden intended for local and farming traffic is now having to cope with vast amounts of leisure traffic either carrying bikers to Gisburn Forest or visitors to the Holden Clough restaurant, a purpose for which it was never intended and one for which it is extremely unsuitable. This has been communicated		
28-106	Ian Willock	6	4.17 & 4.18		Comment	Firstly, paragraph 4.17 is ambiguous. The comment 'there is inadequate parking provision within Holden, and it is debatable in Tosside and Holden;' does not make sense. More important however is the inclusion of a parking need in Holden at all. It should be remembered that extensive consultations and surveys took place in Holden to contribute to the neighbourhood plan and these were accepted by the Steering Group as a valid contribution to the formation of the plan. The comprehensive view of Holden residents was that additional public parking was definitely not wanted since this would worsen the problem of the	See 7.15	See 7.15

Ref.	Consultee	Page	Para.	Policy	Support /	Comments received	Parish Council	Amendments to NP
No.	Name	No.	No.	No.	Object /		Comments	
					Comment			
						unwelcome increase in traffic now passing through the village. The circulated notes from the Holden Meeting of 21st August specifically refer to there being no "wish to have a public car park in village and that vehicles visiting the nursery should be parked within the nursery curtilage." This on street parking issue connected with Holden Clough Nursery was already being dealt with by the Borough. If the overwhelming opinion of Holden residents is to be reflected in the plan, which I understood was indeed the objective, I would suggest that the statement that there is inadequate parking provision in Holden is deleted from Para 4.17. Therefore, it follows that in Para 4.18 under suggested actions, the proposal to "Support improvements to car parking provision in villages." is far too broad and should refer to the specific villages where this need has been identified. This should certainly not include Holden.		
28-107	Ian Willock	29	6.39 & 6.40		Comment	The observation in Local Evidence that there is inadequate parking provision in Holden is extremely misleading and again does not reflect the views of Holden residents who have been consulted extremely thoroughly. There is no wish to extend car parking provision in Holden as this will inevitably worsen the unwelcome increase in traffic now passing through the village. Residents are more than happy for walkers to pass through the hamlet using the existing network of paths but object strongly to the suggestion of a public parking provision which would encourage the	See 7.16	See 7.16

Ref.	Consultee	Page	Para.	Policy	Support /	Comments received	Parish Council	Amendments to NP
No.	Name	No.	No.	No.	Object /		Comments	
					Comment			
						use of Holden as the starting point for such walks and		
						thus destroy the peaceful nature of the hamlet which		
						is core to what makes it attractive in the first place.		
						The circulated notes from the Holden Meeting of 21st		
						August specifically refer to there being no "wish to		
						have a public car park in village and that vehicles		
						visiting the nursery should be parked within the		
						nursery curtilage." The residents' concerns regarding		
						on road parking connected with visitors to Holden		
						Clough nursery are the subject of planning processes		
						within the Borough.		
						If the overwhelming opinion of the Holden residents is		
						to be reflected in the Plan, which I understood was		
						indeed the objective, I would request that the		
						statement that "there is inadequate parking provision		
						in Holden" is deleted from Para 6.39.		
						Therefore, it follows that in Para 6.40 under suggested		
						actions, the proposal to		
						"Support improvements to car parking in villages" is		
						far too broad and I would request that it be modified		
						to refer to the specific villages where the residents		
						have identified this need. This should certainly not		
						include Holden.		
						Returning to Para 6.39, I fail to see how "the lack of		
						roadside footpaths in villages" can be addressed		
						without ruining the character of both Holden and		
						Bolton by Bowland. It was my understanding from the		
						workshop notes that there was some interest in		
						roadside footpaths between villages, but not within		

Ref.	Consultee	Page	Para.	Policy	Support /	Comments received	Parish Council	Amendments to NP
No.	Name	No.	No.	No.	Object /		Comments	
					Comment			
						the villages. If I am correct, I would request the		
						wording be modified to read		
						" of roadside footpaths in between villages."		
						Similarly, in Para 6.40 under suggested actions, I		
						would request the wording be modified to read " of		
						roadside footpaths in between villages ."		
28-108	Ian Willock	52	6		Comment	The extensive consultations in Holden on the issue of	See 7.17	See 7.17
						roads were extremely clear that there was no wish to		
						increase the size of the road from Copy Nook to		
						Holden. It was strongly felt that to do so would very		
						seriously detract from the attractive rural nature of		
						the area. This view was expressed in the circulated		
						notes from the Holden Meeting of 21st August which		
						said "It was strongly agreed that widening the lane		
						was not something that was desirable and would		
						impact adversely on the character of Holden village."		
						The question of asking to have the lane widened was		
						also put in the Holden View questionnaire and 75%		
						were of the opinion that widening would impact		
						adversely on the character of Holden village and the		
						visual aspect of entry into it. Additionally, a significant		
						number thought that widening would increase the		
						current problem regarding excessive speed on this section of road. There is much concern about the		
						volume and speed of traffic now using this and other roads in the village but this issue has to be addressed		
						by other means. There are several possibilities, which		
						have been identified, and I note that this issue has		
						been addressed in Policy BBGF6 and F7.		
						been addressed in Policy BBGF0 and F7.		

Ref.	Consultee	Page	Para.	Policy	Support /	Comments received	Parish Council	Amendments to NP
No.	Name	No.	No.	No.	Object /		Comments	
					Comment			
						I would therefore suggest that the words "too small for the current traffic volumes" rather implies that widening is needed. I request that the above first paragraph be modified to read as follows: - The consultation workshops indicated a strong feeling from Holden residents and other locals that the attractive dry stone walled lane from Copy Nook to Holden intended for local and farming traffic is now having to cope with vast amounts of leisure traffic either carrying bikers to Gisburn Forest or visitors to the Holden Clough restaurant, a purpose for which it was never intended and one for which it is extremely unsuitable. This has been communicated		
29-109	Carole Willock		4.17 & 4.18		Comment	Firstly, paragraph 4.17 is ambiguous. The comment 'there is inadequate parking provision within Holden, and it is debatable in Tosside and Holden;' does not make sense. More important however is the inclusion of a parking need in Holden at all. It should be remembered that extensive consultations and surveys took place in Holden to contribute to the neighbourhood plan and these were accepted by the Steering Group as a valid contribution to the formation of the plan. The comprehensive view of Holden residents was that additional public parking was definitely not wanted since this would worsen the problem of the unwelcome increase in traffic now passing through	See 7.15	See 7.15

Ref.	Consultee	Page	Para.	Policy	Support /	Comments received	Parish Council	Amendments to NP
No.	Name	No.	No.	No.	Object /		Comments	
					Comment			
						the village. The circulated notes from the Holden Meeting of 21st August specifically refer to there being no "wish to have a public car park in village and that vehicles visiting the nursery should be parked within the nursery curtilage." This on street parking issue connected with Holden Clough Nursery was already being dealt with by the Borough. If the overwhelming opinion of Holden residents is to be reflected in the plan, which I understood was indeed the objective, I would suggest that the statement that there is inadequate parking provision in Holden is deleted from Para 4.17. Therefore, it follows that in Para 4.18 under suggested actions, the proposal to "Support improvements to car parking provision in villages." is far too broad and should refer to the specific villages where this need has been identified. This should certainly not include Holden.		
29-110	Carole Willock	29	6.39 & 6.40		Comment	The observation in Local Evidence that there is inadequate parking provision in Holden is extremely misleading and again does not reflect the views of Holden residents who have been consulted extremely thoroughly. There is no wish to extend car parking provision in Holden as this will inevitably worsen the unwelcome increase in traffic now passing through the village. Residents are more than happy for walkers to pass through the hamlet using the existing network of paths but object strongly to the suggestion of a public parking provision which would encourage the use of Holden as the starting point for such walks and	See 7.16	See 7.16

Ref.	Consultee	Page	Para.	Policy	Support /	Comments received	Parish Council	Amendments to NP
No.	Name	No.	No.	No.	Object /		Comments	
					Comment			
						thus destroy the peaceful nature of the hamlet which		
						is core to what makes it attractive in the first place.		
						The circulated notes from the Holden Meeting of 21st		
						August specifically refer to there being no "wish to		
						have a public car park in village and that vehicles		
						visiting the nursery should be parked within the		
						nursery curtilage." The residents' concerns regarding		
						on road parking connected with visitors to Holden		
						Clough nursery are the subject of planning processes		
						within the Borough.		
						If the overwhelming opinion of the Holden residents is		
						to be reflected in the Plan, which I understood was		
						indeed the objective, I would request that the		
						statement that "there is inadequate parking provision		
						in Holden" is deleted from Para 6.39.		
						Therefore, it follows that in Para 6.40 under suggested		
						actions, the proposal to		
						"Support improvements to car parking in villages" is		
						far too broad and I would request that it be modified		
						to refer to the specific villages where the residents		
						have identified this need. This should certainly not		
						include Holden.		
						Returning to Para 6.39, I fail to see how "the lack of		
						roadside footpaths in villages" can be addressed		
						without ruining the character of both Holden and		
						Bolton by Bowland. It was my understanding from the		
						workshop notes that there was some interest in		
						roadside footpaths between villages, but not within		
						the villages. If I am correct, I would request the		
						wording be modified to read		

Ref.	Consultee	Page	Para.	Policy	Support /	Comments received	Parish Council	Amendments to NP
No.	Name	No.	No.	No.	Object /		Comments	
					Comment			
						" of roadside footpaths in between villages."		
						Similarly, in Para 6.40 under suggested actions, I		
						would request the wording be modified to read " of		
						roadside footpaths in between villages ."		
29-111	Carole	52	6		Comment	The extensive consultations in Holden on the issue of	See 7.17	See 7.17
	Willock					roads were extremely clear that there was no wish to		
						increase the size of the road from Copy Nook to		
						Holden. It was strongly felt that to do so would very		
						seriously detract from the attractive rural nature of		
						the area. This view was expressed in the circulated		
						notes from the Holden Meeting of 21st August which		
						said "It was strongly agreed that widening the lane		
						was not something that was desirable and would		
						impact adversely on the character of Holden village."		
						The question of asking to have the lane widened was		
						also put in the Holden View questionnaire and 75%		
						were of the opinion that widening would impact		
						adversely on the character of Holden village and the		
						visual aspect of entry into it. Additionally, a significant		
						number thought that widening would increase the		
						current problem regarding excessive speed on this		
						section of road. There is much concern about the		
						volume and speed of traffic now using this and other		
						roads in the village but this issue has to be addressed		
						by other means. There are several possibilities, which		
						have been identified, and I note that this issue has		
						been addressed in Policy BBGF6 and F7.		
						I would therefore suggest that the words "too small		
						for the current traffic volumes" rather implies that		

Ref.	Consultee	Page	Para.	Policy	Support /	Comments received	Parish Council	Amendments to NP
No.	Name	No.	No.	No.	Object / Comment		Comments	
						widening is needed. I request that the above first paragraph be modified to read as follows: - The consultation workshops indicated a strong feeling from Holden residents and other locals that the attractive dry stone walled lane from Copy Nook to Holden intended for local and farming traffic is now having to cope with vast amounts of leisure traffic either carrying bikers to Gisburn Forest or visitors to the Holden Clough restaurant, a purpose for which it was never intended and one for which it is extremely unsuitable. This has been communicated		
30-112	James Waddington	23 & 24	3.22		Comment	Last line of paragraph needs changing to: New buildings in such situations should be allowed.	Comments noted. Not in accordance with established policies protecting the countryside and AONB	No change
30-113	James Waddington			BBGF3	Comment	Last bullet point: Add additional words to clarify the development meets an identified need as defined by the parish council.	Comments noted.	Bullet to be deleted in accordance with RVBC comments. See 13-47
31-114	Joan Pickup	16	4.17 & 4.18		Comment	Firstly, paragraph 4.17 is ambiguous. The comment 'there is inadequate parking provision within Holden, and it is debatable in Tosside and Holden;' does not make sense. More important however is the inclusion of a parking need in Holden at all.	See 7.15	See 7.15

Ref.	Consultee	Page	Para.	Policy	Support /	Comments received	Parish Council	Amendments to NP
No.	Name	No.	No.	No.	Object /		Comments	
					Comment			
						It should be remembered that extensive consultations and surveys took place in Holden to contribute to the neighbourhood plan and these were accepted by the Steering Group as a valid contribution to the formation of the plan. The comprehensive view of Holden residents was that additional public parking was definitely not wanted since this would worsen the problem of the unwelcome increase in traffic now passing through the village. The circulated notes from the Holden Meeting of 21st August specifically refer to there being no "wish to have a public car park in village and that vehicles visiting the nursery should be parked within the nursery curtilage." This on street parking issue connected with Holden Clough Nursery was already being dealt with by the Borough. If the overwhelming opinion of Holden residents is to be reflected in the plan, which I understood was indeed the objective, I would suggest that the statement that there is inadequate parking provision in Holden is deleted from Para 4.17. Therefore, it follows that in Para 4.18 under suggested actions, the proposal to "Support improvements to car parking provision in villages." is far too broad and should refer to the specific villages where this need has been identified. This should certainly not include		
						Holden.		
31-115	Joan Pickup	29	6.39		Comment	The observation in Local Evidence that there is	See 7.16	See 7.16
			&			inadequate parking provision in Holden is extremely		
			6.40			misleading and again does not reflect the views of		

Ref.	Consultee	Page	Para.	Policy	Support /	Comments received	Parish Council	Amendments to NP
No.	Name	No.	No.	No.	Object /		Comments	
					Comment			
						Holden residents who have been consulted extremely		
						thoroughly. There is no wish to extend car parking		
						provision in Holden as this will inevitably worsen the		
						unwelcome increase in traffic now passing through		
						the village. Residents are more than happy for walkers		
						to pass through the hamlet using the existing network		
						of paths but object strongly to the suggestion of a		
						public parking provision which would encourage the		
						use of Holden as the starting point for such walks and		
						thus destroy the peaceful nature of the hamlet which		
						is core to what makes it attractive in the first place.		
						The circulated notes from the Holden Meeting of 21st		
						August specifically refer to there being no "wish to		
						have a public car park in village and that vehicles		
						visiting the nursery should be parked within the		
						nursery curtilage." The residents' concerns regarding		
						on road parking connected with visitors to Holden		
						Clough nursery are the subject of planning processes		
						within the Borough.		
						If the overwhelming opinion of the Holden residents is		
						to be reflected in the Plan, which I understood was		
						indeed the objective, I would request that the		
						statement that "there is inadequate parking provision		
						in Holden" is deleted from Para 6.39.		
						Therefore, it follows that in Para 6.40 under suggested		
						actions, the proposal to		
						"Support improvements to car parking in villages" is		
						far too broad and I would request that it be modified		
						to refer to the specific villages where the residents		

Ref.	Consultee	Page	Para.	Policy	Support /	Comments received	Parish Council	Amendments to NP
No.	Name	No.	No.	No.	Object /		Comments	
					Comment			
31-116	Joan Pickup	52	6		Comment	have identified this need. This should certainly not include Holden. Returning to Para 6.39, I fail to see how "the lack of roadside footpaths in villages" can be addressed without ruining the character of both Holden and Bolton by Bowland. It was my understanding from the workshop notes that there was some interest in roadside footpaths between villages, but not within the villages. If I am correct, I would request the wording be modified to read " of roadside footpaths in between villages." Similarly, in Para 6.40 under suggested actions, I would request the wording be modified to read " of roadside footpaths in between villages." The extensive consultations in Holden on the issue of	See 7.17	See 7.17
						roads were extremely clear that there was no wish to increase the size of the road from Copy Nook to Holden. It was strongly felt that to do so would very seriously detract from the attractive rural nature of the area. This view was expressed in the circulated notes from the Holden Meeting of 21st August which said "It was strongly agreed that widening the lane was not something that was desirable and would impact adversely on the character of Holden village." The question of asking to have the lane widened was also put in the Holden View questionnaire and 75% were of the opinion that widening would impact adversely on the character of Holden village and the visual aspect of entry into it. Additionally, a significant number thought that widening would increase the		

Ref.	Consultee	Page	Para.	Policy	Support /	Comments received	Parish Council	Amendments to NP
No.	Name	No.	No.	No.	Object /		Comments	
					Comment			
						current problem regarding excessive speed on this section of road. There is much concern about the volume and speed of traffic now using this and other roads in the village but this issue has to be addressed by other means. There are several possibilities, which have been identified, and I note that this issue has been addressed in Policy BBGF6 and F7. I would therefore suggest that the words "too small for the current traffic volumes" rather implies that widening is needed. I request that the above first paragraph be modified to read as follows: - The consultation workshops indicated a strong feeling from Holden residents and other locals that the attractive dry stone walled lane from Copy Nook to Holden intended for local and farming traffic is now having to cope with vast amounts of leisure traffic either carrying bikers to Gisburn Forest or visitors to the Holden Clough restaurant, a purpose for which it was never intended and one for which it is extremely unsuitable. This has been communicated		
32-117	John Pickup	16	4.17 & 4.18		Comment	Firstly, paragraph 4.17 is ambiguous. The comment 'there is inadequate parking provision within Holden, and it is debatable in Tosside and Holden;' does not make sense. More important however is the inclusion of a parking need in Holden at all. It should be remembered that extensive consultations and surveys took place in Holden to contribute to the	See 7.15	See 7.15

Ref.	Consultee	Page	Para.	Policy	Support /	Comments received	Parish Council	Amendments to NP
No.	Name	No.	No.	No.	Object /		Comments	
					Comment			
						neighbourhood plan and these were accepted by the Steering Group as a valid contribution to the formation of the plan. The comprehensive view of Holden residents was that additional public parking was definitely not wanted since this would worsen the problem of the unwelcome increase in traffic now passing through the village. The circulated notes from the Holden Meeting of 21st August specifically refer to there being no "wish to have a public car park in village and that vehicles visiting the nursery should be parked within the nursery curtilage." This on street parking issue connected with Holden Clough Nursery was already being dealt with by the Borough. If the overwhelming opinion of Holden residents is to be reflected in the plan, which I understood was indeed the objective, I would suggest that the statement that there is inadequate parking provision in Holden is deleted from Para 4.17. Therefore, it follows that in Para 4.18 under suggested actions, the proposal to "Support improvements to car parking provision in villages." is far too broad and should refer to the specific villages where this need has been identified. This should certainly not include Holden.		
32-118	John Pickup	29	6.39 & 6.40		Comment	The observation in Local Evidence that there is inadequate parking provision in Holden is extremely misleading and again does not reflect the views of Holden residents who have been consulted extremely thoroughly. There is no wish to extend car parking	See 7.16	See 7.16

Ref.	Consultee	Page	Para.	Policy	Support /	Comments received	Parish Council	Amendments to NP
No.	Name	No.	No.	No.	Object /		Comments	
					Comment			
						provision in Holden as this will inevitably worsen the		
						unwelcome increase in traffic now passing through		
						the village. Residents are more than happy for walkers		
						to pass through the hamlet using the existing network		
						of paths but object strongly to the suggestion of a		
						public parking provision which would encourage the		
						use of Holden as the starting point for such walks and		
						thus destroy the peaceful nature of the hamlet which		
						is core to what makes it attractive in the first place.		
						The circulated notes from the Holden Meeting of 21st		
						August specifically refer to there being no "wish to		
						have a public car park in village and that vehicles		
						visiting the nursery should be parked within the		
						nursery curtilage." The residents' concerns regarding		
						on road parking connected with visitors to Holden		
						Clough nursery are the subject of planning processes		
						within the Borough.		
						If the overwhelming opinion of the Holden residents is		
						to be reflected in the Plan, which I understood was		
						indeed the objective, I would request that the		
						statement that "there is inadequate parking provision		
						in Holden" is deleted from Para 6.39.		
						Therefore, it follows that in Para 6.40 under suggested		
						actions, the proposal to		
						"Support improvements to car parking in villages" is		
						far too broad and I would request that it be modified		
						to refer to the specific villages where the residents		
						have identified this need. This should certainly not		
						include Holden.		

Ref.	Consultee	Page	Para.	Policy	Support /	Comments received	Parish Council	Amendments to NP
No.	Name	No.	No.	No.	Object /		Comments	
					Comment			
						Returning to Para 6.39, I fail to see how "the lack of roadside footpaths in villages" can be addressed without ruining the character of both Holden and Bolton by Bowland. It was my understanding from the workshop notes that there was some interest in roadside footpaths between villages, but not within the villages. If I am correct, I would request the wording be modified to read " of roadside footpaths in between villages." Similarly, in Para 6.40 under suggested actions, I would request the wording be modified to read " of roadside footpaths in between villages."		
32-119	John Pickup	52	6		Comment	The extensive consultations in Holden on the issue of roads were extremely clear that there was no wish to increase the size of the road from Copy Nook to Holden. It was strongly felt that to do so would very seriously detract from the attractive rural nature of the area. This view was expressed in the circulated notes from the Holden Meeting of 21st August which said "It was strongly agreed that widening the lane was not something that was desirable and would impact adversely on the character of Holden village." The question of asking to have the lane widened was also put in the Holden View questionnaire and 75% were of the opinion that widening would impact adversely on the character of Holden village and the visual aspect of entry into it. Additionally, a significant number thought that widening would increase the current problem regarding excessive speed on this section of road. There is much concern about the	See 7.17	See 7.17

Ref.	Consultee	Page	Para.	Policy	Support /	Comments received	Parish Council	Amendments to NP
No.	Name	No.	No.	No.	Object /		Comments	
					Comment			
						volume and speed of traffic now using this and other roads in the village but this issue has to be addressed by other means. There are several possibilities, which have been identified, and I note that this issue has been addressed in Policy BBGF6 and F7. I would therefore suggest that the words "too small for the current traffic volumes" rather implies that widening is needed. I request that the above first paragraph be modified to read as follows: - The consultation workshops indicated a strong feeling from Holden residents and other locals that the attractive dry stone walled lane from Copy Nook to Holden intended for local and farming traffic is now having to cope with vast amounts of leisure traffic either carrying bikers to Gisburn Forest or visitors to the Holden Clough restaurant, a purpose for which it was never intended and one for which it is extremely unsuitable. This has been communicated		
33-120	Mary Walsh					improvements to the road. The Draft Plan promoted by the Steering Group was on the agenda for discussion at the special Parish meeting held on 5 th January. After a short introduction to the plan on which we were not allowed to speak we were asked to vote and although	Comments noted. The Steering Group have no control over the wording with local papers. The	No change
						it was made clear the vote was not for the content of the plan, but merely to send out for public consultation, days later it was reported in the local paper, the parish news and in the letter sent out to	consultee letter stated that the parish council has published the document for	

Ref.	Consultee	Page	Para.	Policy	Support /	Comments received	Parish Council	Amendments to NP
No.	Name	No.	No.	No.	Object /		Comments	
					Comment			
						the public that the parish council had voted to	formal consultation.	
						approve the plan which we hadn't. This some might	All residents have the	
						say is for a small group promoting their own plan.	opportunity to	
							comment on the	
							document.	
33-121	Mary Walsh					The plan is focussed on building houses on four sites	Comments noted.	No change
						in the parish.	Neighbourhood plans	
						(a) all sites are outside the settlement boundary,	can plan for more	
						in an AONB and Conservation Areas.	development than	
						(b) All are in Tier 2 settlements where there is no	proposed by the Core	
						requirement for market housing, and that it is	Strategy. Three sites	
						limited to local needs and regeneration	will be carried	
						benefits	forward into the final	
						(c) It would set a harmful precedent for the	draft plan	
						acceptance of other similar unjustified		
						proposals, and necessitate extending all the	Settlement	
						boundaries which has not been identified in	boundaries to be	
						the adopted Core Strategy.	amended to existing	
						New housing on the sites identified would result in	and allocations	
						significant encroachment of build development in	identified.	
						the BxB Conservation Area, and the Forest of		
						Bowland Area of Outstanding Natural Beauty into	All future	
						the defined open countryside resulting in significant	development will	
						harm to the character and setting and contrary to	have to take account	
						the Ribble Valley Core Strategy	of Conservation Area,	
							AONB and all other	
							policies in NP	
33-122	Mary Walsh					Bolton by Bowland has a small population growth and	Comments noted.	No change
						a housing need wasn't identified in the Housing Needs	Housing Needs	
						Survey	Survey conducted by	

Ref.	Consultee	Page	Para.	Policy	Support /	Comments received	Parish Council	Amendments to NP
No.	Name	No.	No.	No.	Object /		Comments	
					Comment			
							RVBC identified a	
							need for future	
							housing in the	
							parishes	
33-123	Mary Walsh					There is no evidence of what support the community	Comments noted.	No change
						have given. The plan does not represent the	Consultation	
						community or Parish Council members. It undermines	statement will be	
						people's perception and at 51 pages it is too long and	published alongside	
						confusing, and contains more information than the	submitted plan	
						community can possibly digest	explains consultation	
							carried out with	
							community.	
							Whilst produced by	
							PC in consultation	
							with the community,	
							document is used to	
							determine planning	
							applications in the	
							future so all policies	
							require justification	
							and some technical	
							input	
33-124	Mary Walsh					There is nothing to show the protection of high value	Comments noted.	No change
						heritage assets – This plan by virtue of its location	Policy BBGF4 relates	
						would result in an outward expansion of the villages	to protecting	
						into the defined open countryside beyond the	Heritage Assets and	
						settlement limits to the detriment of the character	BBGF5 relates to	
						and appearance of the wider landscape context, and	design of future	
						the value of protection on high level assets in the	development.	
						village of Bolton by Bowland and the historic built		

Ref.	Consultee	Page	Para.	Policy	Support /	Comments received	Parish Council	Amendments to NP
No.	Name	No.	No.	No.	Object /		Comments	
					Comment			
						environment in the designated area, and contrary to	Any expansion of the	
						the policies in the adopted Core Strategy	village would be	
							outwards into open	
							countryside. This	
							plan seeks to do this	
							in a natural and	
							organic way to	
							ensure existing	
							services within the	
							village are sustained	
							and improved.	
33-125	Mary Walsh					There is no evidence that the owners of the land want	Comments noted.	No change
						to build on these sites	Inclusion of sites is	
							agreed with	
							landowner and all	
							sites were submitted	
							as SHLAA sites	
33-126	Mary Walsh					The plans to increase the number of green spaces and	Comments noted.	No change
						the huge costs for advice has cost the parish dearly	Designation of green	
						when a conflict of interest is evident	spaces is not a cost	
							to parish council. It	
							ensures that the	
							space is free from	
							development for the	
22.427	N. () A. () A. (- 1 - 1 - 1 - 1 - 1 - 1 - 1 - 1 - 1 -		-			The wine decoult week noticed a distance of the	future.	No change
33-127	Mary Walsh					The plan doesn't meet national policies satisfy	Comments noted.	No change
						substantive legislative requirements, basic conditions, and is not sustainable development.	Once amendments	
						and is not sustainable development.	are made, plan will meet basic	
							conditions of the	
							conditions of the	

Ref.	Consultee	Page	Para.	Policy	Support /	Comments received	Parish Council	Amendments to NP
No.	Name	No.	No.	No.	Object /		Comments	
					Comment			
							Localism Act as	
							clarified in the Basic	
							Conditions	
							Statement to be	
							submitted alongside	
							this plan to RVBC	
33-128	Mary Walsh					Bolton by Bowland is the only parish in the whole of	Comments noted.	No change
						Ribble Valley promoting a Neighbourhood Plan,	Latest figures	
						further more although around 1000 communities	indicate that over	
						have taken the first formal steps towards producing a	1400 communities	
						plan only 80 draft plans have been produced for	have applied for	
						consultation and only 13 have passed the community	designation. Over	
						referendum stage. So this means 987 have failed	60 referendums have	
						which should give us something to think about.	taken place each	
							with a yes vote	
							There has not been a	
							no vote yet	
							Other parishes are	
							working towards the	
							production of the NP.	
34-129	John Seed			BBGF13	Comment	One local issue that I have become involved in is the	Comments noted	No change
						use of Bailey Lane as an access to the Forestry		
						Commission estate. Until fairly recently Bailey Lane		
						was an important if not main recreational access to		
						the forest for walkers and cyclists. Timber was taken		
						out by various tracks. This recreational activity		
						brought significant business to the Dog and Partridge		
						and other village businesses. Latterly the Forestry		
						Commission have developed their new hub and café		
						and have made Bailey Lane their principal route for		

Ref.	Consultee	Page	Para.	Policy	Support /	Comments received	Parish Council	Amendments to NP
No.	Name	No.	No.	No.	Object /		Comments	
					Comment			
						timber lorries and other heavy traffic whilst at the same time discouraging cyclists and walkers. This development is a decision for the Commission, but it does have an effect on Tosside which should be taken into account in the Plan. The prohibition of vehicle parking at the commission end of Bailey Lane has unintentionally increased parking problems in the centre of the village – something which may need to be addressed.		
35-130	Andrew Marshall				Comment	I am writing in support of the letters written by Tosside Community Link and Tosside Parochial Church Council this week. I am in full agreement with the contents of these letters but would also like to make two further points.	Comments noted	See changes relating to Tosside Community link comments.
35-131	Andrew Marshall	24	6.22		Comment	I suggest that the words in bold below should be added to the last sentence so that it reads" New buildings in such situations would only be considered in very exceptional circumstances as decided by the Parish Council." Without this addition it would mean that these exceptional circumstances would be decided by Ribble Valley BC and would not necessarily take into account local knowledge. In the spirit of Localism, I feel that the Parish Council is in a better place to make this judgement.	Comments noted. Paragraph amended in line with RVBC comments	No change
35-132	Andrew Marshall	25		BBGF3	Comment	Since Policy BBGF1 deals with new housing "within the defined settlement boundaries" Policy BBGF3 must deal with all new housing outside these defined settlement boundaries. If Church Acre is not within the defined settlement boundary of Tosside (see 8a) of TCL letter) it would mean that Policy BBGF3 would	Comments noted. As the site is identified as a housing allocation, it would fall under Policy BBGF1.	No change

Ref.	Consultee	Page	Para.	Policy	Support /	Comments received	Parish Council	Amendments to NP
No.	Name	No.	No.	No.	Object /		Comments	
					Comment			
						apply. Are you sure that "The development meets an		
						identified local need" would be adequate or could it		
						be reworded to say "The development meets a local		
						need identified by the Parish Council".		
36-133	Tosside				Comment	I am writing on behalf of the 8 local resident members	Comments noted	No change
	Parochial					of Tosside Parochial Church Council (PCC) which owns		
	Church					the land in Tosside known as Church Acre (CA),		
	Council					situated behind St Bartholomew's Church and along		
						Bailey Lane. As an Anglican PCC we have a duty to act		
						in the interests of every member of our parish and		
						what follows arises from a fervent desire to serve our		
						community. The PCC fully support the current		
						initiatives in Tosside i.e.		
						a) The application for the funding of a study into the		
						possibility of a district heating system using biomass		
						or ground source heat pumps and some form of		
						electricity generation for the benefit of the		
						community. This benefit would extend to the village's		
						church building which would use the district heating		
						system if it can be demonstrated to provide improved		
						heating for a reasonable cost.		
						b) The feasibility study that is being undertaken to find		
						a way to use Church Acre for the benefit of the		
						community. The real need identified is for a		
						community-led mixed development of homes to help		
						satisfy local needs for housing and also help to regenerate Tosside.		
						We are very clear that the Neighbourhood Plan is		
						extremely important in obtaining widespread support		
						for the implementation of these projects, particularly		
						Tor the implementation of these projects, particularly		

Ref.	Consultee	Page	Para.	Policy	Support /	Comments received	Parish Council	Amendments to NP
No.	Name	No.	No.	No.	Object /		Comments	
					Comment			
						for Church Acre. A number of recent local meetings have demonstrated this support. Accordingly, we have worked with Tosside Community Link, the charity that runs Tosside Community Hall, and have agreed that both organisations would like the following changes made to the draft Neighbourhood Plan (NP): - We have listed these changes in the same order as the January 2015 Consultation Draft Neighbourhood showing page and paragraph numbers.		
36-134	Tosside Parochial Church Council	16	4.19		Comment	This para does not help to sell houses although we can see why you are making the point to get broad band. According to AA Route Planner the longest time for a journey to Leeds or Manchester is 1hr 22minutes so doubling this it is under 3 hours not 2-4 hours. Could this para be reworded to exclude this reference, preferably by deleting the sentence "This location comes	Comments noted. Sentence amended	Paragraph amended to exclude words "of Manchester and Leeds being between two and four hours daily commuting times"
36-135	Tosside Parochial Church Council	22	6.18		Comment	new para 6.18 - (this means all following para numbers need to be changed) - Similar paragraphs to Bolton by Bowland on consultation meetings (see 6.12 to 6.17) should be introduced regarding Tosside. Our suggestion is to insert prior to Policy BBGF1 the following: - " para 6.18 - A possible housing site has been identified in Tosside which could be used to satisfy local housing needs and with the appropriate mix of affordable and open market homes could regenerate the village. A consultation event was held to discuss the idea of a community led development of this site which is	See 17-76	See 17-76

Ref.	Consultee	Page	Para.	Policy	Support /	Comments received	Parish Council	Amendments to NP
No.	Name	No.	No.	No.	Object /		Comments	
					Comment			
						known as Church Acre and to see whether the		
						community supported this development. The meeting		
						was attended by 40 people and there was		
						overwhelming support for this development."		
36-136	Tosside	22		BBGF1	Comment	Change last sentence to read "Development in Tosside	See 17-77	See 17-77
	Parochial					on the preferred site will be limited to a reasonable		
	Church					density consistent with making the project viable as a		
	Council					community led project". (i.e. We do not want to limit		
						the number at this stage. Previous plans of 12		
						dwellings did not use all of the available land)		
36-137	Tosside	35	6.53		Comment	We suggest that the last sentence should read	See 17-78	See 17-78
	Parochial					"The main additional amenity suggested was		
	Church					playground/sports area/park/picnic area in Bolton by		
	Council					Bowland." The key actions from the Tosside workshop		
						included "build small park/playground" and in the		
						Miracle Box under community facilities "playground,		
						outdoor sports area and allotments".		
						No-one raised this point at the latest consultation		
						meeting and as it could impinge on the viability of the		
						development of Church Acre, which is the main		
						priority, we would prefer the reference to Tosside be		
						excluded. During further consultations with the		
						community we will be able to judge the strength of		
						opinion for these facilities and consider whether the		
						Plantation Woodland or some part of Church Acre		
						should be used.		
36-138	Tosside	39	6.63		Comment	The study, which is supported by Tosside residents,	See 17-79	See 17-79
	Parochial					may recommend the installation of wind turbines		
						and/or solar PV arrays. The electricity generated		

Ref.	Consultee	Page	Para.	Policy	Support /	Comments received	Parish Council	Amendments to NP
No.	Name	No.	No.	No.	Object /		Comments	
					Comment			
	Church Council					could be sold to an energy supplier so that the community benefits from this sale in terms of cash not necessarily electricity. If this is agreed a new business could be set up to run it but business is not mentioned in the current NP. We suggest 6.63 should read "This Neighbourhood Plan supports and encourages the installation of all forms of micro and small renewable energy systems to generate heat and power, subject to any new building being sited in the landscape in a sensitive and appropriate manner" If you feel that micro and small needs to be defined, we suggest you use the wording in the Forest of Bowland AONB position statement dated April 2011 para 3.2.		
36-139	Tosside Parochial Church Council	40	6.64		Comment	We suggest this is deleted as it is covered in 6.63 above but the following could be inserted in its place "Collective action to reduce, purchase and manage energy is supported to both save money and reduce our carbon footprint"	See 17-80	See 17-80
36-140	Tosside Parochial Church Council	40		BBGF19	Comment	Renewable Energy. As written it only addresses wind energy and is in line with the FOB position statement para 4.4 We suggest that as far as Tosside is concerned we do not expect to be installing hydro or anaerobic digestion systems in the area but the other items in the AONB position statement should be included. Alternatively, a much shorter policy could be written repeating what has been suggested above in 6.63 and 6.64.	See 17-81	See 17-81

Ref.	Consultee	Page	Para.	Policy	Support /	Comments received	Parish Council	Amendments to NP
No.	Name	No.	No.	No.	Object /		Comments	
					Comment			
36-141	Tosside Parochial Church Council	42			Comment	Map 2 - As drawn, we are very happy with the settlement boundary as it includes Church Acre. However, our understanding is that Church Acre is not within the current settlement boundary. In order that planning permission for homes on Church Acre may more easily be obtained we would like some reference made to extending the settlement boundary to include Church Acre somewhere in the NP. Our suggestion is to insert, perhaps as a new para 6.20 after our suggested new para 6.19, "The settlement boundary for Tosside should be extended to include the area marked in red in Map 2. "We understand that Bolton by Bowland would also like to extend their settlement boundary and may also want this kind of statement.	See 17-82	See 17-82
36-142	Tosside Parochial Church Council	42			Comment	Page 42 Map 2 - This shows the Settlement Boundary including Church Acre but excluding the part of the settlement in Craven so we believe the boundary shown is incorrect. This might be by design but using red for the boundary and red for the new housing site is far from clear so we suggest the settlement boundary should be marked in a contrasting colour. This could be described on Map 2 as "Current Settlement Boundary" to fit in with the note in 8a) above	See 17-82	See 17-82
36-143	Tosside Parochial Church Council					Page 42 Map 2 - This should be revised to extend the red colour which defines the housing site to include the almost triangular piece of land which is above the Old School House.	See 17-82	See 17-82

Ref.	Consultee	Page	Para.	Policy	Support /	Comments received	Parish Council	Amendments to NP
No.	Name	No.	No.	No.	Object /		Comments	
					Comment			
36-144	Tosside Parochial Church Council					Finally, we understand that our suggested wording/changes may need to be changed into "planning speak" if the steering group require it. However, the purpose of this letter is to give you the background and reasons for our suggestions which we trust you will incorporate in the next version of the Neighbourhood Plan.	Comments noted	Changes as above.

Table 2 Responses from the Consultation Bodies to the SEA Screening Report

Consultee	Response
Environment Agency	It is our opinion that any issues within our remit will not have any significant environmental effects and can be dealt with adequately through the provisions made in the National Planning Policy Framework.
Historic England	No response
Natural England	Natural England are in agreement that a full Strategic Environmental Assessment may be required for the Bolton by Bowland and Gisburn Forest Neighbourhood. Plan.

5.0 Post Regulation 14 Consultation

- 5.1 Following the Regulation 14 consultation and the publication of the Strategic Environment Assessment (SEA) Screening Report, the responses indicated that a full Strategic Environmental Assessment was required.
- 5.2 The Parish Council secured funding from Locality to undertake this work and appointed JBA Consulting.
- 5.3 The Scoping Report was produced by JBA Consulting and the three agencies, Natural England, Historic England and Environment Agency were consulted on 9th November 2015. The deadline for return of comments was Monday 14th December 2015.
- Any comments received from the consultees were addressed and the draft Environmental Report was produced to assess the potentially significant environmental effects created as a result of the implementation of the strategy, along with assessment of alternative options.
- 5.5 Natural England, Historic England and Environment Agency were consulted on 22nd March 2016, with a final date for comments of 3rd May 2016.
- Following comments received, the report was amended and the final Environmental Report was produced, along with a Statement of Environmental Particulars.
- 5.7 The Environmental report and Statement of Environmental Particulars are submitted alongside this consultation Statement, the Bolton by Bowland and Gisburn Forest Neighbourhood Plan, and the Basic Conditions Statement.

Appendix I – Neighbourhood Planning Leaflet (January 2014)

Appendix II – Flyer

BOLTON BY BOWLAND AND GISBURN FOREST

NEIGHBOURHOOD PLAN

ISSUES WORKSHOPS

The first Issues Workshop was held in Bolton by Bowland Village Hall on 15th April and was attended by 34 people.

The purpose of the Workshop was to collect views on what people wanted to see included in our Neighbourhood Plan.

The full results of this consultation and the ideas that were put forward are displayed in the Information Centre in Bolton by Bowland and in the Village Hall in Tosside.

Three further Workshops are now planned to ensure we have consulted widely and as many people as possible have had the opportunity to put forward their ideas.

These Workshops will be held

Tues 13th May Bolton by Bowland Village Hall 7.15pm

Tues 20th May Bolton by Bowland Village Hall 7.15pm

May Tosside Village Hall date to be arranged

PLEASE COME ALONG AND LET US KNOW WHAT <u>YOU</u> WANT TO SEE INCLUDED IN OUR NEIGHBOURHOOD PLAN.

ISSUES WORKSHOPS Apr/ May 2014

7.30 <u>Introduction</u> Update and Content

(Short intro outlining current position with work on Plan and summarising format and content of workshop programme, including discussion groups of 6 or so around separate tables)

7.40 <u>Overall Aim</u>

(Groups discuss draft of Plan's overall aim which is then put aside to be returned to later in the programme)

7.50 <u>Miracle Box</u>

(Each participant asked to jot down note in answer to question – 'If you had a magic wand, what is the one thing above all else that you would make different?'

These ideas are discussed in groups and then each participant finalises his/her own individual idea and puts it into a 'Miracle Box')

8.05 What is Good + Action Points

(Each group produces flipchart listing things that are good about where we live and then identifies at least 3 priority action points to preserve or enhance them)

8.30 What is not Good + Action Points

(Each group produces flipchart listing things that are not so good about where we live and then identifies at least 3 priority action points to change them)

8.55 Overall Aim

(Groups asked to re-examine overall aim in the light of discussions they have just had. Comments or amendments invited from individuals or groups – to be jotted down on piece of paper and then collected in)

9.0 <u>Plenary Session</u>

(Main points taken from each grouping in turn and listed on flipchart. Discussion on cross section of views.

Individual flipcharts collected from each group to form record of the meeting.)

9.20 <u>Critique and what Next</u>

(Plenary discussion on format of workshop and its suitability for rolling out to further meetings and/or using similar approach for subsequent stages in consultation process)

9.30 <u>Close</u>

Appendix II – Report from Issues Workshops (April/May 2014)

Question What are the issues which we want our Neighbourhood Plan to address?

A 'pilot' was held on 15th April to test the workshop design.

Those who had expressed interest at the first series of workshops and provided contact details so they could be kept in touch were invited and asked to extend the invitation to any others who were interested in making a contribution. 34 people attended.

Response was positive and there was support for rolling out the same model at a further series of workshops. These were held in May

13th May Bolton by Bowland 16 attended 20th May Bolton by Bowland 12 attended 23rd May Tosside 18 attended

All the workshops were lively and constructive suggestions were made in them all across a range of issues.

Overall Aim

Several groups were happy with the wording as suggested and most endorsed the twin ideas of growth and preservation, although improvements in wording were put forward. The importance of 'sustainability' came up in several suggestions.

Taking account of these, the proposed overall aim definition is

'The purpose of our Neighbourhood Plan is to provide for sustainable growth which enhances the traditional character and lifestyle of our communities'

'Miracle Box' and What is good/not good and Actions Required

The outcomes from these sections were recorded and have been circulated to those attending. The following is a synopsis of the main points.

1 Population/Housing

Current Situation

Comments were made in all workshops on the sustainability of the community and preservation/extension of amenities into the future. It was felt that the age balance in the population profile would need to be addressed in that there is an aging profile and a relative lack of younger people

Suggested Actions

- Selective new housing and especially an investigation into affordable housing in the right places and on the right conditions, perhaps specifically for younger people.
- Encouragement of conversion of barns/existing buildings for housing provision in the countryside.
- Sheltered housing or housing for older residents.

2 Community Facilities

Current Situation

All workshops emphasised the value of a strong sense of community, friendly people and active involvement in community activities. The importance of the existing village amenities was stressed and there was concern that some of these had been lost or were under threat, and so needed supporting and extending.

Suggested Actions

- Support and encourage existing amenities i.e. churches and chapels, school, village halls, pubs, shop.
- Encourage greater involvement in existing organisations by a wider cross section, and especially greater participation by younger people.
- The main additional amenity suggested was playground/sports area/park/picnic area (in both Bolton by Bowland and Tosside)
- Other suggestions were for allotments and bowling green.

3 Environment

Current Situation

A lot of emphasis was placed on the attractive and unspoilt natural beauty of our environment, not only in terms of scenery and wildlife but also the traditional and historical, and yet diverse character of our villages. The importance of our AONB location was recognised as well as access to the countryside for walking and cycling, or just good fresh air.

Suggested Actions

- Need to include plan to preserve the natural beauty of the area
- Strict planning constraints to ensure any development preserves the traditional character of the environment, including landscape

4 Transport/Roads

Current Situation

General accessibility and relatively quiet roads are valued but widespread concern was expressed about deterioration in a number of areas

Suggested Actions

Action needs to be considered and options identified to address

- Poor bus services in Tosside and non-existent in Bolton by Bowland
- Negative impact of increased traffic volume, size and speeds
- Inadequate car parking provision in villages
- Lack of roadside footpaths in villages and roads generally not pedestrian friendly

5 Services

Current Situation

Suggested Actions

- All workshops looked for improvements in electronic communications/broadband.
- Improvements were also identified as needed in gas and water services.

6 Business/Employment

Current Situation

Suggested Actions

- There was support for promoting tourism and developing local businesses, including through conversion of old or unused buildings in appropriate ways.
- Action in other areas such as improving public transport, better electronic communications and sustaining pubs and shops would also encourage business development.

July 2014

Bolton by Bowland and Gisburn Forest Neighbourhood Plan

NEWSLETTER

This newsletter is being delivered to all households to let everyone know where we have got to in putting together our Neighbourhood Plan.

ISSUES WORKSHOPS

The 4 workshops held in April/May endorsed the overall aim of the Plan and identified the main issues which people wanted the Plan to address.

OVERALL AIM

The purpose of our Neighbourhood Plan is to provide for sustainable growth which enhances the traditional character and lifestyle of our communities.

ISSUES/SUGGESTED OPTIONS

POPULATION/HOUSING

- Selective new housing and especially an investigation into affordable housing in the right places and on the right conditions, perhaps especially for younger people
- Encouragement of conversion of barns/existing buildings for housing provision in the countryside
- Sheltered housing or housing for older residents

COMMUNITY FACILITIES

- Support and encourage existing amenities i.e. churches and chapels, school, village halls, pubs, shops
- Main additional amenity suggested was playground/park/picnic area in both Bolton by Bowland and Tosside
- Other suggestions were for allotments and Bowling Green

ENVIRONMENT

- Need to include plan to preserve the natural beauty of the area
- Ensure any development preserves the traditional character of the area

TRANSPORT/ROADS

- Improved bus services
- Address negative impact of increased traffic volume, size and speeds

• Lack of roadside footpaths in villages and roads generally not pedestrian friendly

SERVICES

• Improvements in electronic communications/ broadband and other services

BUSINESS/EMPLOYMENT

• Promote tourism and develop local businesses

TIMETABLE

The Steering Group are working on developing policies and options in all these areas and, with support and advice from Kirkwells Planning Consultants, are hoping to have a Draft Plan in place by early Autumn, say September/October.

CONSULTATION EVENTS

We are fully committed to a thorough consultation process. The following two main consultation events are to be held in July/August.

ENVIRONMENT AND COUNTRYSIDE FORUM

To be held in Bolton by Bowland Village Hall starting at 7pm on Tuesday 29th July. It's an informal presentation and discussion evening with local specialists in countryside and environment issues. See Separate flyer for more details.

HOUSING - OPEN DAY/SURGERY

In early August, RVBC will be issuing a Housing Needs Survey to all households in our Parish. There will be a 4week period in which it has to be completed.

To coincide with this, we are holding an Open Day on housing matters. It will be on Wednesday 6^{th} August and members of the Steering Group will be available between 2 - 4 pm and 7 – 9pm. See separate flyer for details

This is an opportunity to discuss various options for housing and to give your views as well as to get a good understanding of the questionnaire, especially completion of Part 2 which relates to friends/family members with housing needs now and into the future

YOUR CONTRIBUTION IS VITAL

We are encouraged by the positive response we have had from residents and we would urge you to continue your involvement through attending events and also giving us your views in whatever way you are comfortable with.

Appendix IV - Formal Consultation on the Draft Neighbourhood Development Plan - Monday 12th January 2015 until 5pm Sunday 22nd February 2015.

Copy of Email and letter



Claire Bradley <claire.kirkwells@gmail.com>

Bolton-by-Bowland, Gisburn Forest & Sawley Neighbourhood Plan

1 message
Jerry Holmes <jrd.holmes@btinternet.com> To: "Bowland Forest (Higher) PC" <rachel@rachelcarr.orangehome.co.uk>, Cllr Bridget Hilton <cllr.hilton@ribblevalley.gov.uk>, Cllr Michael Ranson <cllr.ranson@ribblevalley.gov.uk>, Cllr Rosie Elms <cllr.elms@ribblevalley.gov.uk>, Corporate Property Lancs CC <kate.grimshaw@lancashire.gov.uk>, County Cllr Albert Atkinson <albert.atkinson@lancashire.gov.uk>, County Cllr David Smith <david.smith@lancashire.gov.uk>, Craven DC <sbr></sbr> <sbrown@cravendc.gov.uk>, Economic Development Lancs CC <philip.megson@lancashire.gov.uk>, Environment Directorate Lancs CC <stuart.perigo@lancashire.gov.uk>, Grindleton PC <e.barry.holden@gmail.com>, Hellifield PC <hellifieldpc@gmail.com>, Horton Parish Meeting <mberry.malwyn@tiscali.co.uk>, Long Preston PC <clerk@longprestonpc.org.uk>, Lower Bowland Forest PC <elsiemiller07@gmail.com>, Nigel Evans MP <evansn@parliament.uk>, Paythorne Parish Meeting <stella@paythorne.com>, Planning & Strategy Lancs CC <ri><ri><ri><ri><ri><ri><ri><evansn@garliament.uk>, Paythorne Parish Meeting <stella@paythorne.com>, Planning & Strategy Lancs CC <colin.hirst@ribblevalley.gov.uk>, Ribble Valley BC <colin.hirst@ribblevalley.gov.uk>, Ribble Valley BC <ali><ali><ali><a><a><a><a><a><a><a><a><a><a><a><a><a></ali></ali></ali></colin.hirst@ribblevalley.gov.uk></colin.hirst@ribblevalley.gov.uk></stella@paythorne.com></evansn@garliament.uk></ri></ri></ri></ri></ri></ri></ri></stella@paythorne.com></evansn@parliament.uk></elsiemiller07@gmail.com></clerk@longprestonpc.org.uk></mberry.malwyn@tiscali.co.uk></hellifieldpc@gmail.com></e.barry.holden@gmail.com></stuart.perigo@lancashire.gov.uk></philip.megson@lancashire.gov.uk></sbrown@cravendc.gov.uk></david.smith@lancashire.gov.uk></albert.atkinson@lancashire.gov.uk></kate.grimshaw@lancashire.gov.uk></cllr.elms@ribblevalley.gov.uk></cllr.ranson@ribblevalley.gov.uk></cllr.hilton@ribblevalley.gov.uk></rachel@rachelcarr.orangehome.co.uk></jrd.holmes@btinternet.com>
Dear All
Please find attached a letter regarding the Consultation Period for the Bolton-by-Bowland, Gisburn Forest and Sawley Neighbourhood Plan plus a Representation Form should you wish to make comments thereon.
Yours faithfully
Cathy Holmes
Cathy Holmes
Clerk to Bolton-by-Bowland, Gisburn Forest and Sawley Parish Council
2 attachments
6 wk consultation letterFinal.docx 16K



FW: Bolton-by-Bowland, Gisburn Forest & Sawley Neighbourhood Plan

1 message

Jerry Holmes < jrd.holmes@btinternet.com>

12 January 2015 at 17:34

To: Blackburn Diocese < ronnie.semley@blackburn.anglican.org>, Bolton by Bowland CofE School < head@bolton-bybowland.lancs.sch.uk>, Clitheroe Chamber of Trade <secretary@clitheroechamber.co.uk>, Coal Authority <emily.hrycan@english-heritage.gov.uk>, Forest of Bowland AONB <elliott.lorimer@lancashire.gov.uk>, Highways Agency <kristian.marsh@highways.gsi.gov.uk>, Lancashire Public Health <clphnetwork@centrallancashire.nhs.uk>, Lancs Constabulary <Timothy.Ellams@lancashire.pnn.police.uk>, Lancs Enterprise Partnership <kathryn.molloy@lancashire.gov.uk>, Lancs Fire and Rescue <enquiries@lancsfirerescue.org.uk>, Lancs Wildlife Trust <t.graham@lancswt.org.uk>, Mobile Operators Association <john.cooke@ukmoa.org>, National Grid Assets <richard.howard@nationalgrid.com>, National Grid Design <lorna.millington@uk.ngrid.com>, National Grid Gas Distribution <networkplanningnw@uk.ngrid.com>, Natural England <kate.wheeler@naturalengland.org.uk>, Network Rail <assetprotectionInwnorth@networkrail.co.uk>, NHS Property <david.peers@property.nhs.uk>, NHS Property
Consultations <local.plans@property.nhs.uk>, Ribble Rivers Trust <vic@ribbletrust.com>, Tosside Community Link <tosside@hotmail.co.uk>, United Utilities <planning.liaison@uuplc.co.uk>, Whalley Chamber of Trade <enquiries@whalleychamber.co.uk>

Dear All

Please find attached a letter regarding the Consultation Period for the Bolton-by-Bowland, Gisburn Forest and Sawley Neighbourhood Plan plus a Representation Form should you wish to make comments thereon.

Yours faithfully

Cathy Holmes

Cathy Holmes

Clerk to Bolton-by-Bowland, Gisburn Forest and Sawley Parish Council

2 attachments



6 wk consultation letterFinal.docx 16K

B x B NP Rep FormFinal.docx 16K

Letter attached

Bolton-by-Bowland, Gisburn Forest & Sawley Parish Council

January 2015

Dear Sir/Madam

<u>Public Consultation on the Bolton by Bowland and Gisburn Forest Draft Neighbourhood</u> Development Plan

I am writing to advise you that the Bolton by Bowland and Gisburn Forest Draft Neighbourhood Development Plan has been published for consultation by the Parish Council. The Draft Neighbourhood Development Plan has been prepared by a Steering Group on behalf of the Parish Council following informal public consultation on the vision, objectives and key issues.

The consultation period runs for 6 weeks from 19th January 2015 to 1st March 2015

Hard copies of all Neighbourhood Plan Consultation documents can be viewed at the following locations:

Village Hall – Bolton by Bowland
Village Shop – Bolton by Bowland
Information Centre – Bolton by Bowland
St Peter & St Paul's Church – Bolton by Bowland
Community Hall – Tosside.
St Bartholomew's CE Church - Tosside

In addition, all Parish Council members and Neighbourhood Plan Steering Group members have a copy available for viewing.

The documents can also be viewed and downloaded from www.tsbparish.org.uk

A Representation Form is provided for comments, but the Parish Council also welcomes comments by email or in writing.

If you wish to submit comments by e-mail, these should be e-mailed to jrd.holmes@btinternet.com.

All e-mails should include details of your name, address and organisation

or by post to:

Cathy Holmes
Clerk to Bolton by Bowland, Gisburn Forest and Sawley Parish Council
Higher Scarloom House,
Holden,
Lancashire.
BB4 7PF

Following the public consultation process on the Draft Neighbourhood Plan, the Plan will be amended where necessary and submitted to Ribble Valley Borough Council together with supporting documentation, including the Consultation Statement setting out who has been consulted, how the consultation has been undertaken and how the representations received have informed the Plan.

Ribble Valley Borough Council will then re-consult, before the Plan is subjected to an Examination by an Independent Examiner. Once any further amendments have been made the Plan will be subjected to a local Referendum, and then Made by the Borough Council and used to determine planning applications in Bolton by Bowland and Gisburn Forest.

If you require any further information, please contact the Parish Clerk at the address provided above.

Yours Sincerely

Bolton-by-Bowland, Gisburn Forest and Sawley Parish Council

Response Form

Bolton by Bowland and Gisburn Forest Neighbourhood Plan


Public Consultation 19th January to 1st March 2015

Representation Form

PLEASE COMPLETE AND RETURN ONE FORM FOR EVERY COMMENT MADE

Office Use Only Consultee No.

		Representation No.
		the full Bolton by Bowland and Gisburn Forest onsultation Draft and not the Key Point Summary
Name		
Organisation		
Address		
Email (for correspondence)		
Page Number Paragraph Number Policy Number	erer? Please use a sep	parate form for each comment.
	pjecting, or making a	comment? (Please Tick √)
Support Object		
Making a Comment		
Please use the box bel	ow and overleaf for a	ny comments.



Cathy Holmes

Clerk to Bolton by Bowland, Gisburn Forest and Sawley Parish Council Higher Scarloom House,

Holden,

Lancashire.

BB4 7PF

Or email: jrd.holmes@btinternet.com

Consultation List

Organisation	Contact	Address	Address 1	Address 2	Address 3	Email Address
Bowland Forest						
(Higher) Parish		Langden Holme				
Council	Mrs R A Carr	Cottage	Dunsop Road	Whitewell	BB7 3AU	rachel@rachelcarr.orangehome.co.uk
Bowland Forest			Little			
(Lower) Parish		Cruck Cottage,	Bowland			
Council	Mrs E Miller	Dinking Green	Road	Whitewell	BB7 3BN	elsiemiller07@gmail.com
Gisburn Parish		Higher Scarloom		Bolton-by-		
Council	Mrs C Holmes	House	Holden	Bowland	BB7 4PF	<u>ird.holmes@btinternet.com</u>
Grindleton Parish	Mr Barry Holden		Grindleton			
Council	LLD(Hons)	Woodcroft	Road	Grindleton	BB7 4QL	e.barry.holden@gmail.com
Horton Parish			Horton-in-			
Meeting	Mr M Berry	The Manse	Craven	Gisburn	BD23 3JT	mberry.malwyn@tiscal.co.uk
Newsholme &						
Paythorne Parish						
Council	Mrs S Rosthorn	Belvedere	Paythorne	BB7 4JD		
Rimington & Middop						
Parish Council	Mr D T King	2 Carr's Croft	Rimington	Clitheroe	BB7 4EN	dtk.carrscroft@yahoo.com
Slaidburn &						
Easington Parish	Mrs Alison					
Council	Robinson	The Olde Stables	Catlow Road	Slaidburn	BB7 3AQ	alisonrob@hotmail.co.uk
Waddington Parish		3 Knock Knowles				
Council	Mrs Natalie Cox	Drive	Clitheroe	BB7 2JF		natcox@hotmail.com
West Bradford						
Parish Council	Mr D Sharp	30 Bowland Court	Clitheroe	BB7 1AS		davidsharp2301@gmail.com
Halton West Parish						
Council	Mr C S E Yorke	Halton Place	Hellifield	Skipton	BD23 4LJ	
Wigglesworth Parish				•		
Council	Dr David Clarke	2 Geldard Cottages	Wigglesworth	Skipton	BD23 4RB	

Ribble Banks Group Parish Council	Mrs B M Roos	8 Milestone House	Kirkby Lonsdale	Cumbria	LA6 2FE	
Councillor Rosemary Joan Elms Councillor Richard	Councillor Rosemary Elms Councillor	East View	Newton-in- Bowland 2 Station	Clitheroe	BB7 3DY	cllr.elms@ribblevalley.gov.uk
Else Sherras Ribble Valley	Richard Sherras	Woodhaven	Road	Rimington	BB7 4DR	cllr.sherras@ribblevalley.gov.uk
Constituency	Nigel Evans MP	Brooklyn Cottage	Main Street	Pendleton	BB7 1PT	evansn@parliament.uk
Ribble Valley Borough Council	Mr Colin Hirst Mr S Brown,	Council Offices	Church Walk	Clitheroe	BB7 2RA	colin.hirst@ribblevalley.gov.uk
Craven District Council	Forward Planning	1 Belle Vue Square	Broughton Road	Skipton	BD23 1FJ	sbrown@cravendc.gov.uk
Lancashire County Council	Mr R Camp	Planning & Strategy Economic	County Hall	Preston	PR1 OLD	richard.camp@lanashire.gov.uk
Lancashire County Council Lancashire County	Mr P Megson	Development Strategy & Policy Corporate Property	County Hall	Preston	PR1 OLD	Philip.megson@lancashire.gov.uk
Council	Mrs K Grimshaw Director of	Group	County Hall	Preston	PR1 OLD	kate.grimshaw@lancashire.gov.uk
Lancashire County Council Lancashire County	Highways and Transport	PO Box 78 Environment	County Hall	Preston	PR1 8XJ	
Council Lancashire County	Mr S Perigo	Directorate	County Hall	Preston	PR1 8RD	stuart.perigo@lancashire.gov.uk
Council North Yorkshire	Mr A Simpson Mr C Bunnage,	Sustainable Travel	County Hall	Preston	PR1 OLD	alasdair.simpson@lancashire.gov.uk
County Council	Regional &	County Hall	Course Lane	Northallerton	D17 9AD	carl.bunnage@northyorks.gov.uk

Strategic Planning

	Dia		24 Chanal			
DT	Planning	DD400C Dialilance	21 Chapel	N 4 = = la = = + =	N42 7D A	
ВТ	Consultations	PP100C, Dial House Rural Development	Street	Manchester	M3 7BA	
DEFRA local		Service Suites 3.3 & 3.4	Electra Way 3 Chepstow	Crewe	CW1 6GJ	
English Heritage	E Hrycan Planning Advisor	Canada House	Street	Manchester	M1 5FW Bamber	emily.hrycan@english-heritage.gov.uk
	- Sustainable	Lutra House, Dodd	Off Seedlee	Walton	Bridge	
Environment Agency Forest of Bowland	Places Team Mr Elliott	Way	Road 4 Root Hill	Summit Whitwell	PR5 8BX Dunsop	alex.hazel@environment-agency.gov.uk
AONB	Lorimer	The Stables	Estate Yard	Road	Bridge	elliott.lorimer@lancashire.gov.uk
Highways Agency	Asset Manager	Piccadilly Gate	Store Street	MANCHESTER 110	M1 2WD	kristian.marsh@highways.gsi.gov.uk
Homes &				Birchwood		
Communities Agency	Director	HCA Warrington	Arpley House 149	Boulevard		
Homes &			Tottenham			
Communities Agency Homes &	G Geddes	Maple House	Court Road	LONDON	W1T 7BN	
Communities Agency Lancashire	Mr T Warburton	1 Piccadilly Gardens	Manchester Saunders	M1 1EG		
Constabulary		Resource Directorate	Lane	Hutton	Preston	lan.cosh@lancashire.pnn.police.uk ribbleValley.NPT@lancashire.pnn.police.uk
Lancashire Public	Mr James					
Health	Mechan	Room SB4	County Hall	Preston	PR1 OLD	clphnetwork@centrallancashire.nhs.uk
						jim.mechan@centrallancashire.nhs.uk
Lancashire Care NHS Lancashire						lct.enquiries@lancashirecare.nhs.uk
Enterprise	Ms K Molloy,	Lancashire County				
Partnership	Head of LEP Co-	Council	PO Box 100	Preston	PR1 OLD	kathryn.molloy@lancashire.gov.uk

	ordination and Development					
Lancashire Wildlife						
Trust	Mr T Graham					t.graham@lancswt.org.uk
Mobile Operators						
Association	Miss C Jude	10 Bridge Street	London	EC4A 4AD		john.cooke@ukmoa.org
	Mr R Howard,					
	Asset					
National Grid	Management	UK Distribution				richard.howard@nationalgrid.com
National Grid	Ms L Millington, D Mr S Harris,	esign Manager				lorna.millington@uk.ngrid.com
National Grid Gas	Network		Brick Kiln			
Distribution	Planning	Block 4, Area 6	Street	Hinckley	LE10 ONA	networkplanningnw@uk.ngrid.com
		Cheshire, Gtr	Mail Hub			
		Manchester,	Block B,			
	K Wheeler - Lead	Merseyside &	Government	Whittington		
Natural England	Advisor	Lancashire Area	Builidngs	Road	Worcester	kate.wheeler@naturalengland.org.uk
	Mr Neil Clark					
Natural England	Area Manager Consultation					neil.clark@naturalengland.org.uk
Natural England	Service	Hornbeam House	Electra Way	Crewe	CW1 8GJ	consultations@naturalengland.org.uk
Natural Eligianu	Town Planning	Horribeam House	4 Travis	Ciewe	CVVIOG	consultations@naturalengland.org.uk
Network Rail	Team NW	Floor 3, Square One	Street	Manchester	M1 2NY	assetprotectionInwnorth@networkrail.co.uk
NHS Property	Mr D Peers					david.peers@property.nhs.uk
NHS Property	W. D. CC. 3					<u>advialpeers@propertynmstak</u>
Consultations	Mr M Adams					local.plans@property.nhs.uk
North Yorkshire						
Police	Estates Division	Newby Wiske Hall	Newby Wiske	Northallerton	DL7 9HA	
	Planning & Local					
The Coal Authority	Authority Liaison	200 Lichfield Lane	Berry Hill	Mansfield	NG17 4RG	planningconsultation@coal.gov.uk
	Development	Thirlmere House,				
	Servies & Asset	Lingley Mere	Lingley Green	_		
United Utilities	Protection Team	Business Park	Avenue	Gt Sankey	WA5 3LP	planning.liaison@uuplc.co.uk

Clitheroe Chamber of Trade Whalley Chamber of Secretary@clitheroechamber.co.uk	
Whalley Chamber of	
Trade enquiries@whalleychamber.co.uk	
East Lancs Chamber	
of Trade Mr Mike Damms <u>info@chamberelancs.co.uk</u>	
Champion Bowland North East Lancs Admin @championbowland.org.uk	
Ramblers Clayton le	
Association 101 Blackburn Rd Moors Accrington BB5 5JT	
Ribblesdale Ribble Rivers Trust Hanson Cement Works Clitheroe vic@ribbletrust.com	
Ribble Rivers Trust Hanson Cement Works Clitheroe <u>vic@ribbletrust.com</u> Communications Cathedral	
Blackburn Diocese Manager Church House Close Blackburn BB1 5AA ronnie.semley@blackburn.anglican.org	
Lancashire Fire and Rescue	
Headquarters Garstang Road Fulwood Preston PR2 3LH enquiries@lancsfirerescue.org.uk	
<u>karentomlinson@lancsfirerescue.org.uk</u>	
Ladybridge Hall Chorley New NWAS NHS Trust Headquarters Road Bolton BL1 5DD nicola.miles@nwas.nhs.uk	
North West	
& West Government Whittington	
Forestry Commission Midlands Hub Buildings Road Worcester WR5 2FR enquiries.northengland@forestry.gsi.gov.u	ık
Ann Groves,	
Tosside Community Community Hall Tosside Community Group Manager Hall Tosside N Yorks BD23 4SQ tosside@hotmail.co.uk	
Bolton by Bowland Bolton-by-	
CofE School Gisburn Road Bowland Clitheroe BB7 4NP head@bolton-by-bowland.lancs.sch.uk	

Copy of Consultation Flyer



Bolton by Bowland and Gisburn Forest Neighbourhood Plan Key Point Summary January 2015



Bolton by Bowland and Gisburn Forest Neighbourhood Plan (2015-2028) Key Point Summary

This is a summary document of the key points from the Bolton by Bowland and Gisburn Forest Neighbourhood Plan. It includes a list of all the policies in it, together with a brief explanation of the main aim of each policy. This document is intended as a handy guide to the Plan; to see more detail and the actual wording of the policies, please refer to the full Neighbourhood Plan. This is available to view or download from our website www.tsbparish.org.uk and copies can be viewed in the following locations:

Village Hall - Bolton by Bowland
Village Shop - Bolton by Bowland
Information Centre - Bolton by Bowland
St Peter & St Paul's Church - Bolton by Bowland
Community Hall - Tosside.
St Bartholomew's CE Church - Tosside

In addition to the policies, the Neighbourhood Plan details Parish Actions which will be taken forward by the Parish Council.

Background

The Bolton-By-Bowland & Gisburn Forest Neighbourhood Plan (the Plan) has been produced by a Steering Group of 6 local resident volunteers, and reflects the views of our community following surveys and consultation events over the last two years. The aim of the Plan is to set out policies that will be used to help determine future planning applications. The policies provide a guide to the type of development that is in keeping with our Parish, and where any development should be located.

Aim

The aim of the Neighbourhood Plan is to provide for sustainable growth which enhances the traditional character and lifestyle of our communities.

To achieve this aim the plan identifies the following objectives:

OBJECTIVE 1

To support a level of housing growth that is proportionate to the size and function of the designated area, its villages and hamlets and to ensure that new housing in the area is provided in a suitable range of tenures, types and sizes so that local people of all ages can continue to live in the area in a suitable home, families are attracted to the area, and local housing needs are met.

OBJECTIVE 2

To maintain the existing character and building styles of the area whilst allowing appropriate limited development.

OBJECTIVE 3

To protect and improve existing transport facilities, infrastructure and services.

OBJECTIVE 4

To promote local employment and ensure future development supports existing strengths of the area to enhance the rural economy and improve tourism facilities.

OBJECTIVE 5

To protect and enhance existing community facilities.

OBJECTIVE 6

To ensure that the Bolton by Bowland and Gisburn Forest Neighbourhood Plan promotes sustainable development for this and future generations by protecting key environmental assets (e.g. AONB, greenspaces and natural landscapes) and taking account of constraints (e.g. flooding).

In order to achieve these objectives, the plan details the following Bolton by Bowland and Gisburn Forest Planning Policies:

Policy BBGF1 - Scale and Type of New Housing Development

Over the plan period, within the defined settlement boundaries of Bolton by Bowland, Tosside and Holden (Map 1, 2, and 3 respectively), proposals for new small scale housing development will only be permitted where it meets the following criteria:

- It is located on the preferred sites shown on the proposals map for Bolton by Bowland;
- It is located on the preferred site shown on Map 2 for Tosside;
- It would not lead to the loss of open space, shops or other local facilities;
- · It has appropriate access;
- · Contributes to character and amenity of village;
- Is in accordance with all other relevant policies within this plan.

Development in Bolton by Bowland on the preferred sites will be up to 6 dwellings on each site allocated to a maximum of 12 dwellings in total.

Development in Tosside on the preferred site will be a maximum of 12 dwellings in total

Policy BBGF2- Phasing of New Housing Development

New housing in Bolton by Bowland on allocated sites will be provided in a phased manner over the plan period (up to 2028) to avoid over provision at the beginning of the plan period and to meet future demand.

Phase 1 - Site 1 to be developed as a mixed local greenspace/housing site for a maximum of 6 houses to include both market housing and affordable housing.

Phase 2 - A review will be undertaken by the Parish Council 5 years after the completion of Site 1 to establish the extent to which this development has contributed to the overall aim and objectives of this Plan. The Parish Council will then organise a full consultation exercise with the community on whether a second phase is needed and whether Site 2 or Site 3 is most appropriate. Site 3 will only be developed if this consultation exercise shows that it has the support of the majority of the community.

The future development will be a maximum of 6 dwellings, and appropriate green space/local amenity space.

Policy BBGF3 - Housing in Existing Countryside Settlements and Farmsteads

New housing development will be permitted in existing countryside settlements and farmsteads subject to specific criteria relating to the conversion of existing buildings, the replacement of an existing dwelling or development that meets an identified local need.

Policy BBGF4 - Protecting Heritage Assets

All new development within the conservation area and/or within the setting of a listed building will be expected to preserve and enhance the positive attributes of the heritage asset.

Policy BBGF5 - General Design Principles

All new development within the Parish will be permitted when it meets the strict criteria.

Policy BBGF6 - Traffic Management

Proposals for improvements in road safety and traffic management and the provision of/improvements to public transport will be fully supported by the Neighbourhood Plan. This includes proposals for traffic calming in Bolton by Bowland and the road from Bolton by Bowland to Holden.

Policy BBGF7 - Transport Improvements

Developer contributions and Community Infrastructure Levy payments will be sought towards the following within the parish:

- Highway improvement schemes to promote the safety of pedestrians and cycle users;
- Traffic calming measures, pedestrian priority schemes and the reduction in traffic speeds on routes through the village centre;
- Increasing public and community transport to and from the designated area.

The Parish Council will work with and encourage providers of public transport to provide as full a service as is needed to support future development in the village.

Policy BBGF8 - Supporting Development of Communications Infrastructure

The development of new, high speed broadband infrastructure to serve the Parish will be supported where it is sympathetically designed and when appropriate suitably camouflaged.

All new development will be required to make provision for high speed broadband and other communication networks.

Policy BBGF9 - Footpaths/Connectivity

Proposals for the enhancement and improvement of the existing footpath network within the designated area will be supported.

Proposals for improved linkages and accessibility within Bolton by Bowland and Gisburn Forest and to the areas beyond will be supported.

All new proposals should include enhancements to maximise accessibility to residents and to support local biodiversity:

Policy BBG10 - Supporting Existing Local Employment

Existing sources of local employment will be protected.

Policy BBGF11 - New Local Employment Opportunities

The development of new local employment opportunities will be permitted providing that they are sustainable and do not have a detrimental impact on residential amenities and traffic, do not lead to loss of green spaces and are sustainable.

Policy BBGF12 - Rural Enterprise and Farm Diversification

New employment development will be permitted in existing countryside settlements and farmsteads subject to specific criteria relating to the conversion of existing buildings, and the impact on the landscape.

Policy BBGF13 - Tourism Development

Proposals that contribute to the visitor economy and new visitor accommodation will be encouraged by the Neighbourhood Plan subject to specific criteria.

Proposals to change the use of existing holiday accommodation to residential will be resisted.

Policy BBGF14 - Protection of Local Green Spaces

The Local Green Spaces listed below and shown on the Proposals Map are protected from development in accordance with Paragraphs 76 and 77 of the NPPF:

- 1. Village Green
- 2. Stocks Green
- 3. War memorial and garden
- 4. Cricket Field/adjoining sports area
- 5. Croft between church and Hellifield Road
- 6. Parkland towards King Henry Mews

New development which impacts adversely on the openness of these sites will not be permitted.

Policy BBGF15 - Protection of Local Community Facilities

There will be a presumption in favour of the re-use of local community facilities for health and community type uses.

The Neighbourhood Plan will permit proposals for new, and improvements to, existing community facilities

Policy BBGF16 - Protecting and Enhancing Local Landscape Character

All development proposals will have to show regard to the distinctive landscape character of the Forest of Bowland Area of Outstanding Natural Beauty (AONB). New development proposals will be required to demonstrate consideration of the landscape design principles listed.

Policy BBGF17 - Flooding

All new development (in Flood Zone 2 or 3) is required to be flood resilient. Development should be designed to reduce the consequences of flooding and to facilitate recovery from the effects of flooding.

New development should also incorporate flood-resistant construction to prevent entry of water or to minimise the amount of water that may enter a building, where there is flooding outside. This could include boundary walls and fencing such as solid gates with waterproof seals, and where possible integral drains or fencing where the lower levels are constructed to be

more resistant to flooding.

Policy BBGF18 - Water Management and Surface Water Run-off

New development should be designed to maximise the retention of surface water on the development site and to minimise runoff. Sustainable drainage systems (SuDS) should be implemented wherever possible.

Policy BBGF19 - Renewable Energy

Where appropriate, micro and small scale wind energy development may be accommodated within the landscape. Micro scale wind energy development particularly in locations where there would be a strong functional relationship with existing development such as farm buildings and views of it would be constrained by the topography is likely to be the most appropriate form of wind energy development for the AONB. Small scale wind farms may be appropriate for the AONB provided that they do not cause unacceptable harm to the natural beauty and special quality of the landscape.

Parish Actions

In the Issues Workshops, a lot of emphasis was placed on the value of the attractive and unspoilt beauty of our environment and the need was identified for a plan to preserve it.

This requirement is addressed in the Neighbourhood Plan in policies set out under Objective 2 (Maintaining Character), Objective 3 (Infrastructure and Services), Objective 5 (Community Facilities and Local Green Space) and Objective 6 (Natural Environment)

Within the general framework of the policies set out in these sections, there are initiatives which lie outside the strict remit of the Neighbourhood Plan and which can be progressed under the existing authority of the Parish Council.

There are therefore a number of initiatives on which work has already started and which will be progressed alongside work arising from the Neighbourhood Plan.

1 Local Green Spaces

Sites are identified in the Plan for designation as Local Green Spaces in Bolton by Bowland. Some of these are existing open spaces with public access whose maintenance and upkeep will continue under existing arrangements. The main additional site is the croft between the Church and Hellifield Road

Once this is designated as Local Green Space it is proposed to develop proposals for discussion with the landowner to open this up to public access and to develop it as a village amenity.

Proposals could include

- Public footpath as part of Heritage Trail through village
- Restoration of former use as orchard with traditional fruit tree varieties
- Development of existing water source (spring?) as pond or similar water feature
- Clearance and general improvement of banks alongside Kirk Beck
- Traditional meadowland/wildflower area with appropriate maintenance regime
- · Seating area including shelter

With regards to the Parkland towards King Henry Mews the proposal is to identify this area as Local Green Space because of its importance to the traditional character and attractiveness of the village, looking in and looking out. Preservation of the trees is an integral feature and may need a tree succession plan. It is not intended that any change is made from its current usage as grazing land

2 Children's Playground/Picnic Area

This was identified as a requirement in the Issues Workshops.

We are investigating possibilities either within one of the areas designated as Local Green Space or as part of the local amenity element of development of Site 1 as a 'mixed 'site.

3 Heritage and Nature Trails

i) Heritage Trail

It is proposed to create a Heritage Trail in Bolton by Bowland which will be a marked route through the village centre identifying buildings and points of historical interest. A reasonably good quality leaflet and appropriate website entries will publicise it.

The intention is to create something which residents can enjoy and identify with, as well as helping to attract visitors.

From discussions so far with AONB, RVBC it is likely that this initiative will also include an upgrading of the Information Centre.

ii) Nature Trails

Two circular walks from Bolton by Bowland centre have been identified, both of which are existing rights of way, with perhaps minor adjustments.

Our intention is to upgrade both e.g. better waymarks, improvements to terrain, possible plantings/protection of trees/vegetation, and maybe notices to draw attention to points of interest along the walk.

Publicity would again be from leaflets and use of websites, which would include detailed directions for the walks. Again this is intended to be for the benefit of local residents, and to attract visitors

4 Countryside Partnership

Work has been done to identify the key sites already recognised by various bodies as being of particular value/interest in our local natural environment.

These are primarily 2 Sites of Special Scientific Interest (SSSI's), 2 Regionally Important Geological Sites (RIG's) and 26 Biological Heritage Sites (BHS's).

There may be others that need to be added to the list e.g. all roadside verges. Current responsibility for maintenance and general supervision is mixed and not always clear.

The proposal is to establish a 'Countryside Partnership' led by the Parish Council but including all organisations with an interest/responsibility in the identified sites. The key task of the Countryside Partnership would be to agree a complete list of sites, establish an annual maintenance/management regime for each one, and monitor its implementation as well as looking at improvement projects and additions where appropriate.

Organisations we would need to involve include AONB, Natural England, RVBC, LCC, Ribble Rivers Trust, Woodland Trust.

Part of the Parish Council's role would be to consult with local residents and owners and ensure that the maintenance schedule meets expressed needs e.g. securing a balance between road safety and protection of natural habitat in looking at roadside verges.

5 Trees and Ancient Woodland

A number of the above sites, in whole or in part, are ancient woodland and so would be included in Countryside Partnership proposals. We will also look at the possibility of creating small areas of new woodland as part of proposals on Local Green Spaces, Nature trails and the 'village amenity' element of 'mixed sites'.

6 Roads to Holden & Bolton by Bowland/Holden Bus Services

The consultation workshops indicated a strong feeling from Holden residents that the road from the Copy Nook to Holden village was too small for the current traffic volumes. This has been communicated to Lancashire County Council but with limited budget they are not proposing any changes. The Parish Council has adopted this issue and will continue to propose & discuss with the County Council possible improvements to the road.

Timetabled Bus services to Holden and Bolton-By-Bowland are non-existent. As part of the Neighbourhood Plan this issue was discussed with Lancashire Council. There are no plans to divert or provide new services to these settlements but the Council have noted the absence of services and stated they will continue to review the situation. In particular the Neighbourhood Plan team promoted the possibility of diverting the 282 services through Bolton-By-Bowland. The Parish Council has been tasked to continue to promote availability of bus services.

The consultation is taking place from 19th January 2015 to 1st March 2015

View or download the full version of the Neighbourhood Plan by visiting

www.tsbparish.org.uk

Hard copies of the full document are available to view at the following locations:

Village Hall - Bolton by Bowland Village Shop - Bolton by Bowland Information Centre - Bolton by Bowland St Peter & St Paul's Church - Bolton by Bowland Community Hall - Tosside. St Bartholomew's CE Church - Tosside

In addition all Parish Council members and Neighbourhood Plan Steering Group members have a copy available for viewing.